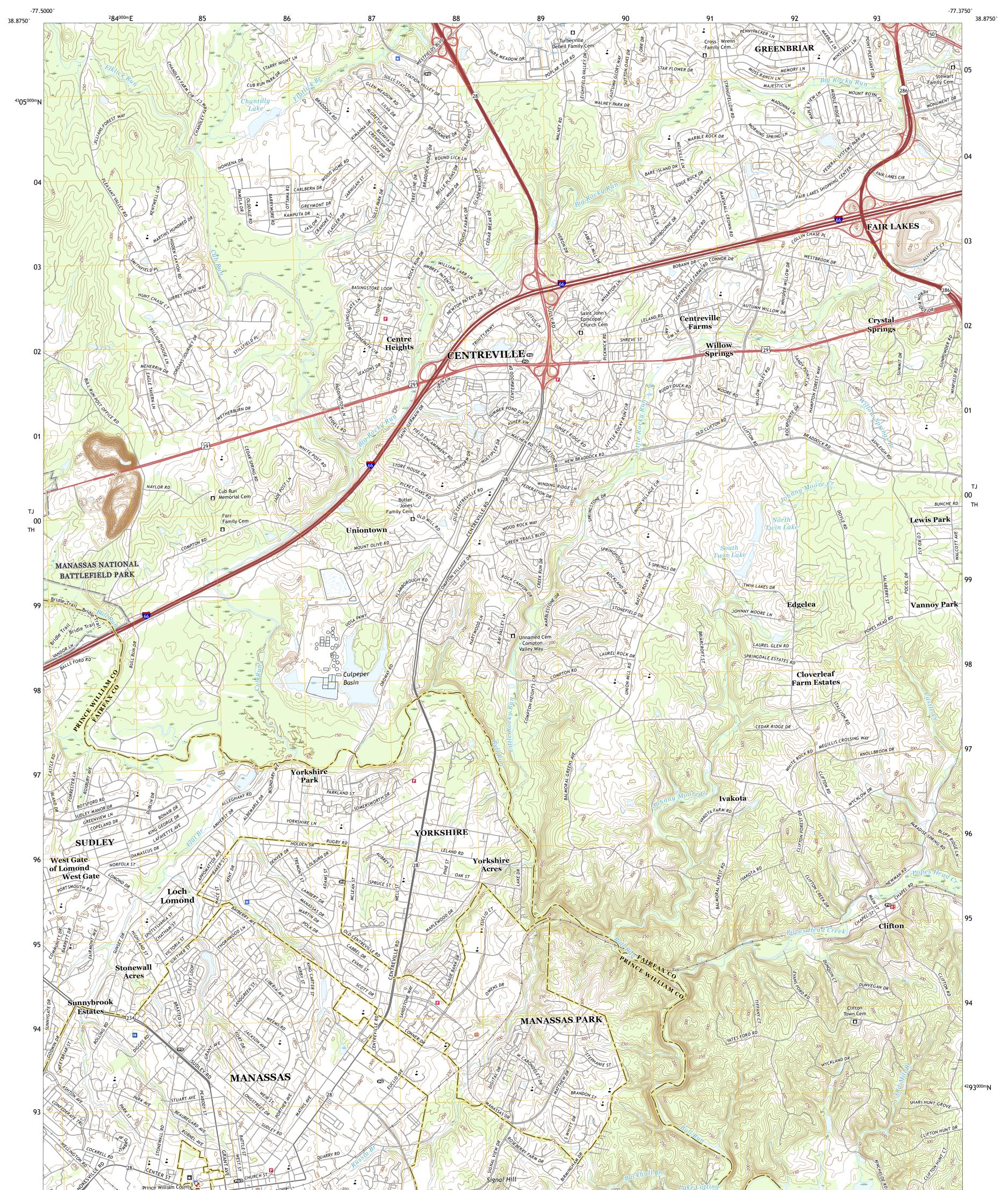
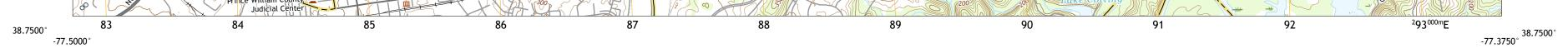


U.S. DEPARTMENT OF THE INTERIOR U.S. GEOLOGICAL SURVEY



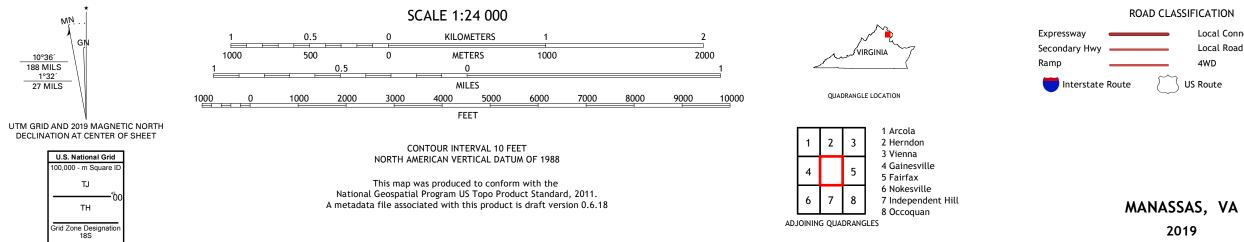
MANASSAS QUADRANGLE VIRGINIA 7.5-MINUTE SERIES





Produced by the United States Geological Survey North American Datum of 1983 (NAD83) World Geodetic System of 1984 (WGS84). Projection and 1 000-meter grid: Universal Transverse Mercator, Zone 18S This map is not a legal document. Boundaries may be generalized for this map scale. Private lands within government reservations may not be shown. Obtain permission before entering private lands.

Imagery... Roads..... ...NAIP, July 2016 - September 2016 U.S. Census Bureau, 2016GNIS, 1979 - 2019 Names....National Hydrography Dataset, 1899 - 2019National Elevation Dataset, 2013 - 2015Multiple sources; see metadata file 2017 - 2018 Hydrography..... Contours.. Boundaries... ..FWS National Wetlands Inventory 1980 - 1994 Wetlands...



Local Connector Local Road 4WD US Route State Route

NSN. 7 6 4 3 0 1 6 4 0 0 8 9 1 NGA REF NO. US GS X 2 4 K 2 7 3 9 7