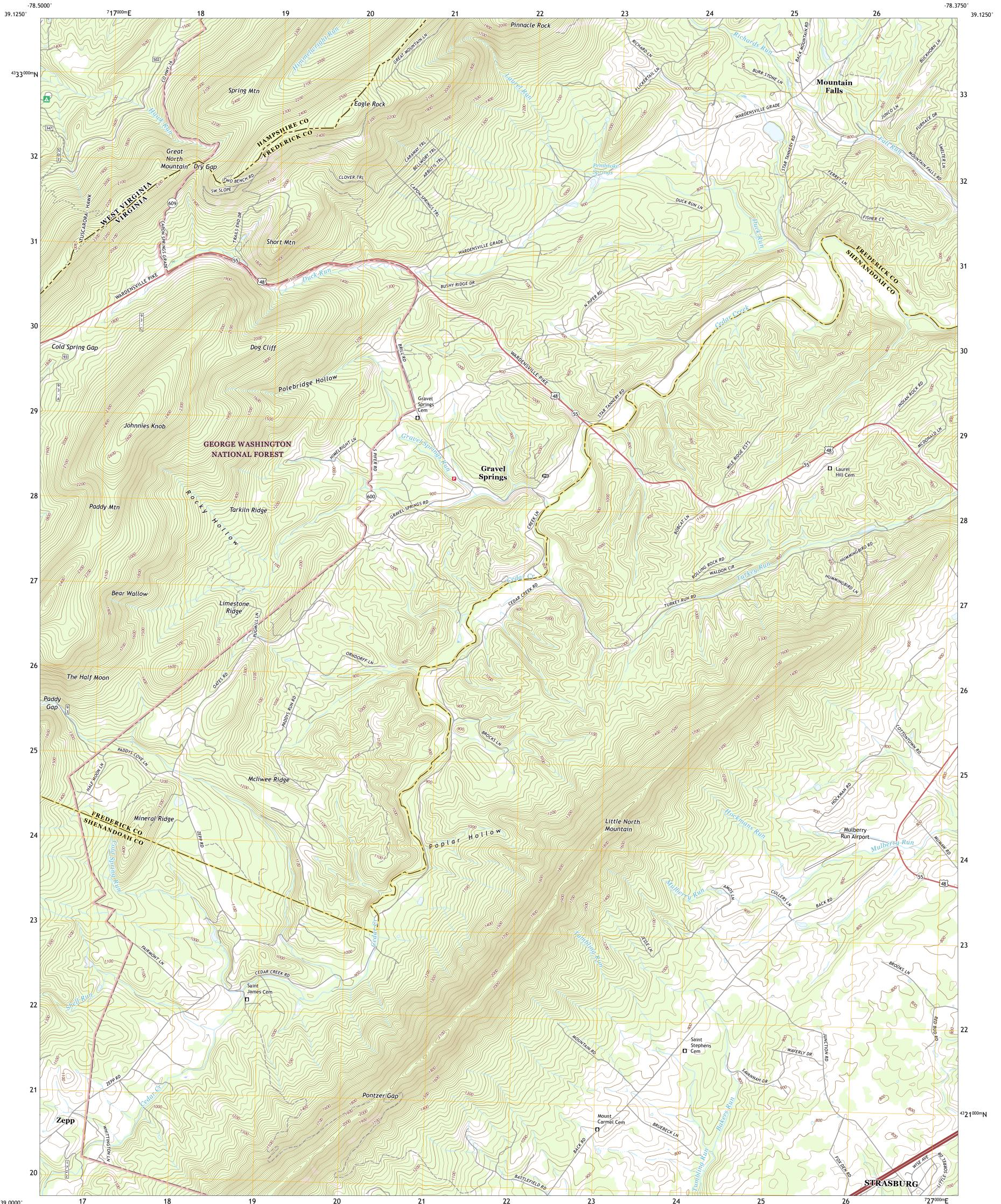
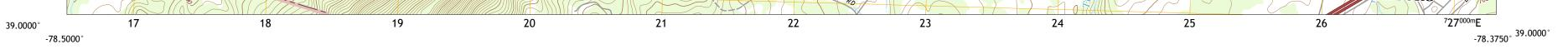




USSEST SEPARCE USSEST

MOUNTAIN FALLS QUADRANGLE VIRGINIA - WEST VIRGINIA 7.5-MINUTE SERIES






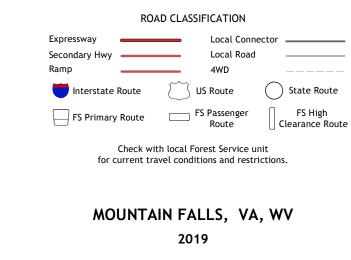
Produced by the United States Geological Survey North American Datum of 1983 (NAD83) World Geodetic System of 1984 (WGS84). Projection and 1 000-meter grid:Universal Transverse Mercator, Zone 17S This map is not a legal document. Boundaries may be generalized for this map scale. Private lands within government reservations may not be shown. Obtain permission before entering private lands.

.....NAIP, July 2016 - September 2016 Imagery.... Roads..... .....National Hydrography Dataset, 2001 - 2019 .....National Elevation Dataset, 2005 .....Multiple sources; see metadata file 2017 - 2018 Hydrography..... Contours.. Boundaries..... Wetlands Inventory ..FWS National 1982 Wetlands.....

MN.

10°3′ 179 MILS





3 Hayfield 4 Wardensville

5 Middletown

6 Woodstock

7 Toms Brook

8 Strasburg

## NSN. 7 6 4 3 0 1 6 4 0 0 9 3 9 NGA REF NO. US GS X 2 4 K 3 0 9 2 4