



USSEST SEPARCE USSEST

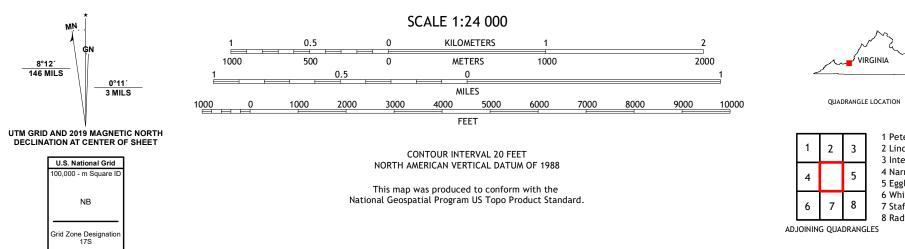
PEARISBURG QUADRANGLE VIRGINIA - GILES COUNTY 7.5-MINUTE SERIES

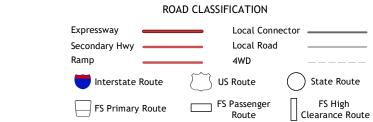




Produced by the United States Geological Survey North American Datum of 1983 (NAD83) World Geodetic System of 1984 (WGS84). Projection and 1 000-meter grid: Universal Transverse Mercator, Zone 17S This map is not a legal document. Boundaries may be generalized for this map scale. Private lands within government reservations may not be shown. Obtain permission before entering private lands.

Imagery.... Roads..... ...NAIP, October 2018 - October 2018 U.S. Census Bureau, 2016 - 2016 rice Lands......FSTopo Data Roads within US Forest Service Lands...... with limited Forest Service updates, 2012 Names..... Hydrography... Contours.... Boundaries.. Wetlands.....FWS National Wetlands Inventory 1982





1 Peterstown

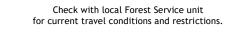
2 Lindside


4 Narrows

5 Eggleston

6 White Gate 7 Staffordsville 8 Radford North

3 Interior





2022