
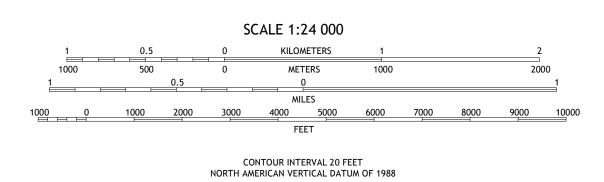


79

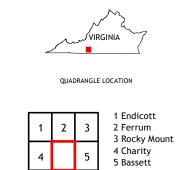
36.7500°



Grid Zone Designation 17S



This map was produced to conform with the National Geospatial Program US Topo Product Standard, 2011. A metadata file associated with this product is draft version 0.6.18



ADJOINING QUADRANGLES

6 Patrick Springs 7 Sanville

8 Martinsville West



⁵89^{000m}E

-80.0000° 36.7500°