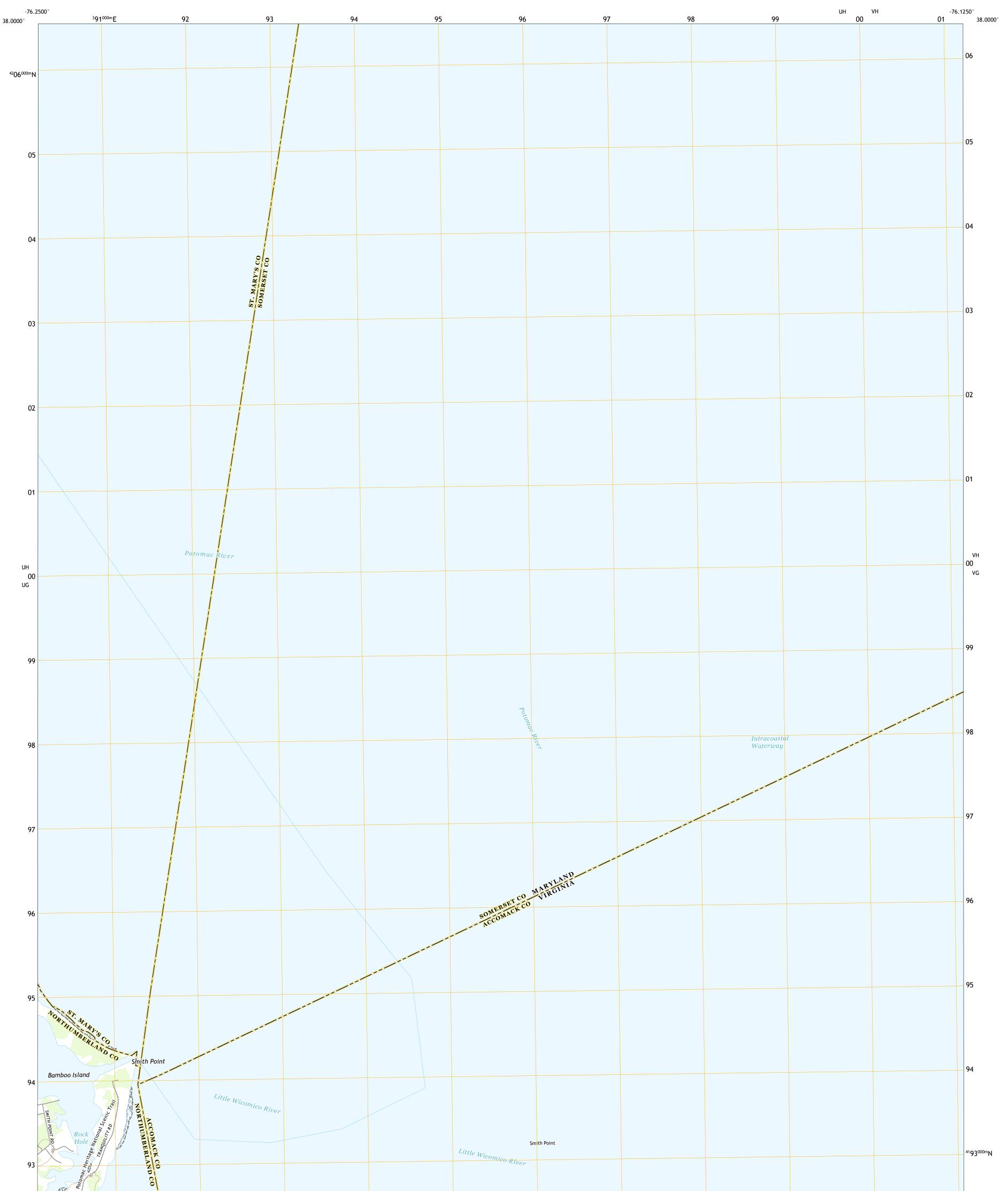





SMITH POINT QUADRANGLE VIRGINIA - MARYLAND 7.5-MINUTE SERIES





Produced by the United States Geological Survey North American Datum of 1983 (NAD83) World Geodetic System of 1984 (WGS84). Projection and 1 000-meter grid:Universal Transverse Mercator, Zone 18S This map is not a legal document. Boundaries may be generalized for this map scale. Private lands within government reservations may not be shown. Obtain permission before entering private lands.

 Imagery......NAIP, June 2016 - September 2016

 Roads..........U.S.
 Census

 Bureau,
 2016

 Names.......GNIS, 1979 - 2015

 Hydrography.....National
 Hydrography Dataset,

 Contours.....National
 Elevation

 Dataset,
 1999

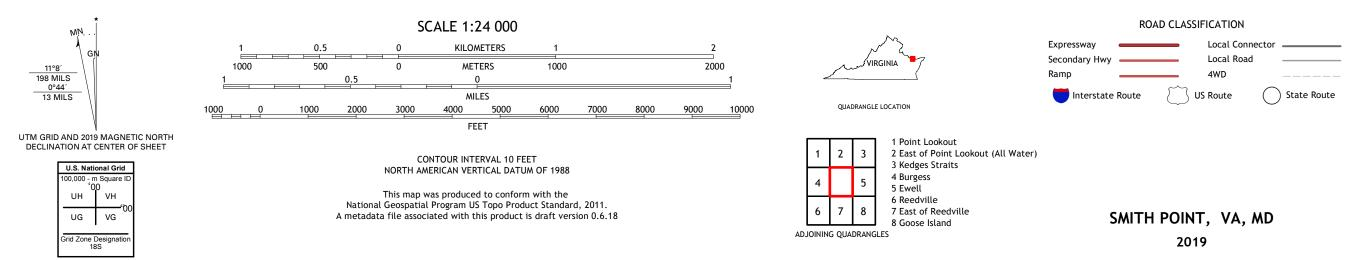
 Boundaries.....Multiple
 sources;

 See
 metadata

 Wetlands......FWS
 National

 Wetlands
 Inventory

 Not
 Available



NSN. 7 6 4 3 0 1 6 4 0 1 0 7 3 NGA REF NO. US GS X 2 4 K 4 1 7 8 3