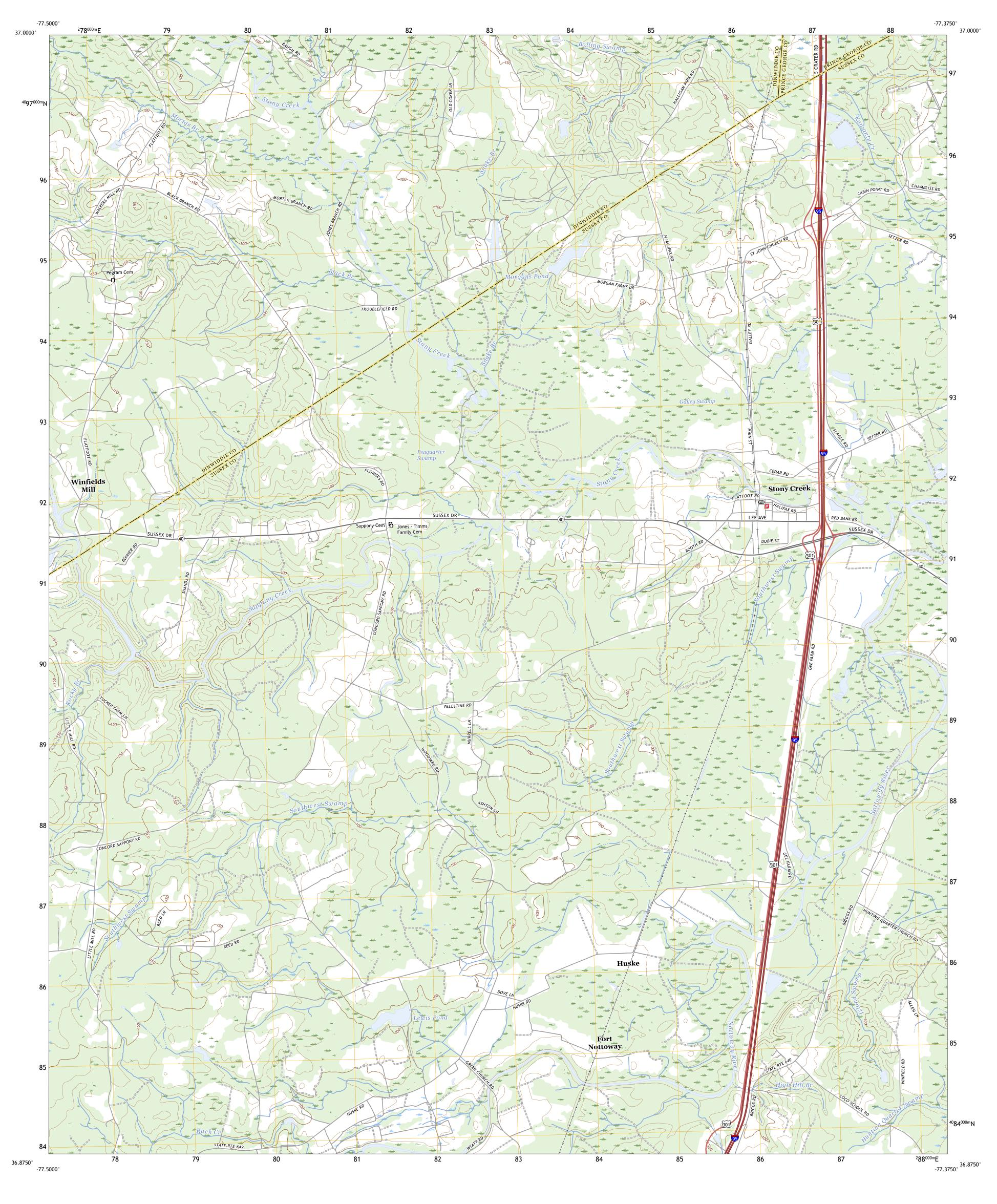




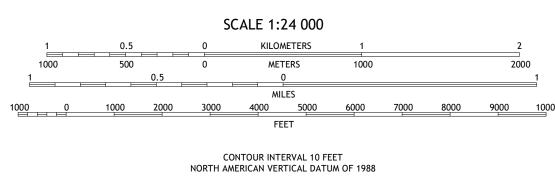
U.S. DEPARTMENT OF THE INTERIOR
U.S. GEOLOGICAL SURVEY







Grid Zone Designation



This map was produced to conform with the National Geospatial Program US Topo Product Standard.



ADJOINING QUADRANGLES

3 Templeton

4 Cherry Hill 5 Sussex 6 Purdy 7 Jarratt

