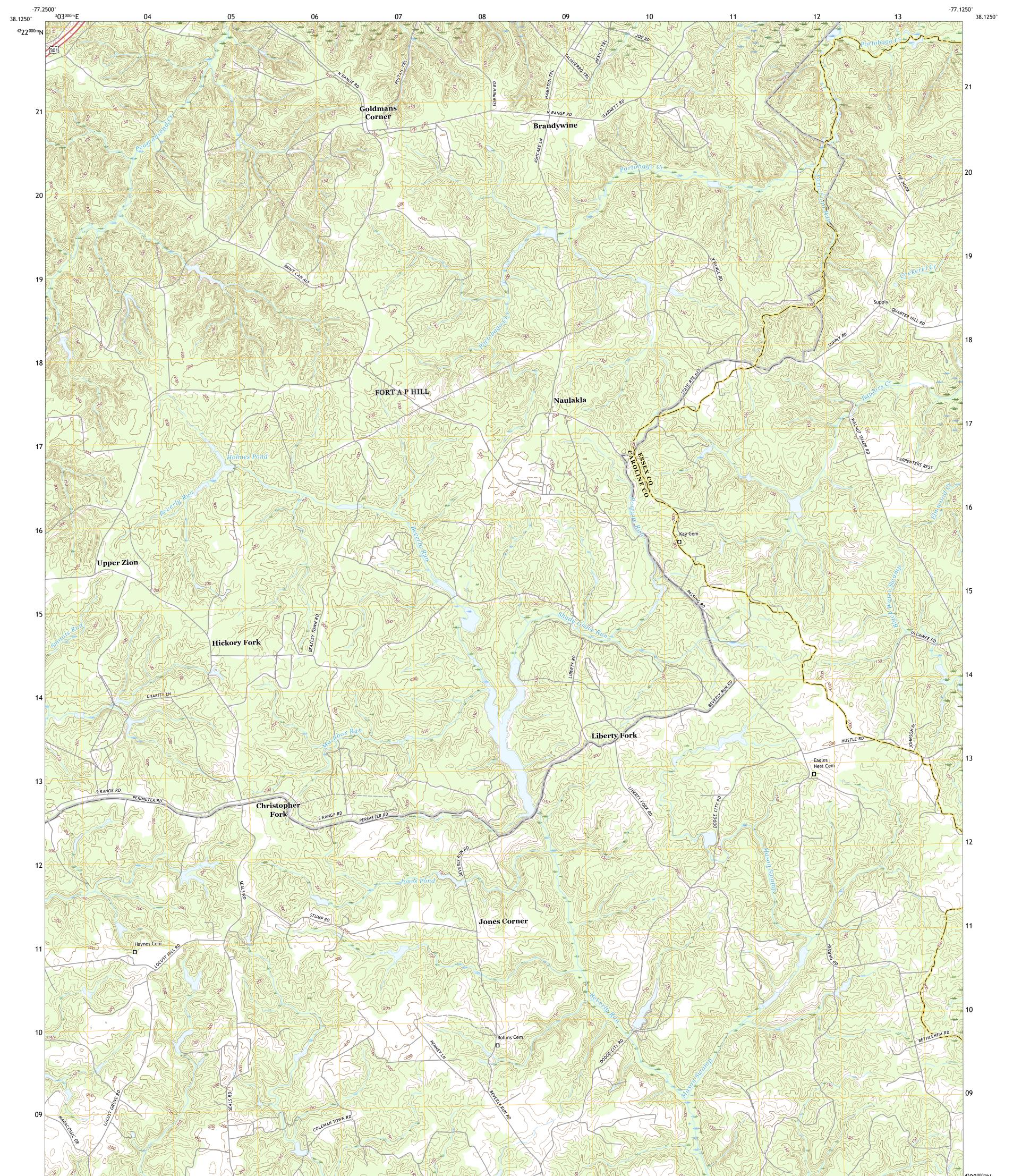
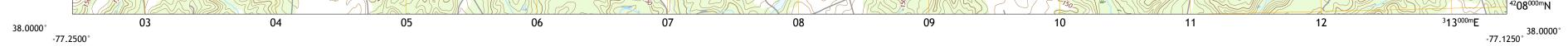




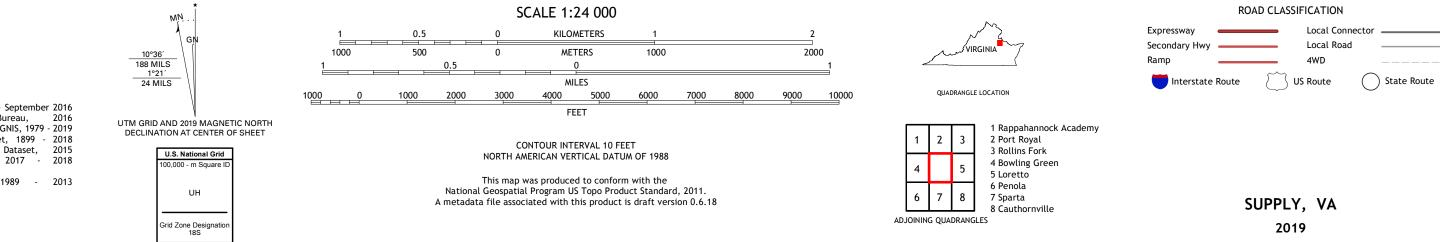
SUPPLY QUADRANGLE VIRGINIA 7.5-MINUTE SERIES





Produced by the United States Geological Survey North American Datum of 1983 (NAD83) World Geodetic System of 1984 (WGS84). Projection and 1 000-meter grid:Universal Transverse Mercator, Zone 18S This map is not a legal document. Boundaries may be generalized for this map scale. Private lands within government reservations may not be shown. Obtain permission before entering private lands.

Imagery......NAIP, July 2016 - September 2016<br/>Roads......U.S. Census Bureau, 2016<br/>Names......GNIS, 1979 - 2019<br/>Hydrography.....National Hydrography Dataset, 1899 - 2018<br/>Contours.....National Elevation Dataset, 2015<br/>Boundaries.....Multiple sources; see metadata file 2017 - 2018<br/>Wetlands.....FWS National Wetlands Inventory 1989 - 2013



## NSN. 7 6 4 3 0 1 6 4 0 1 1 1 2 NGA REF NO. US GSX 2 4 K 4 3 8 9 5