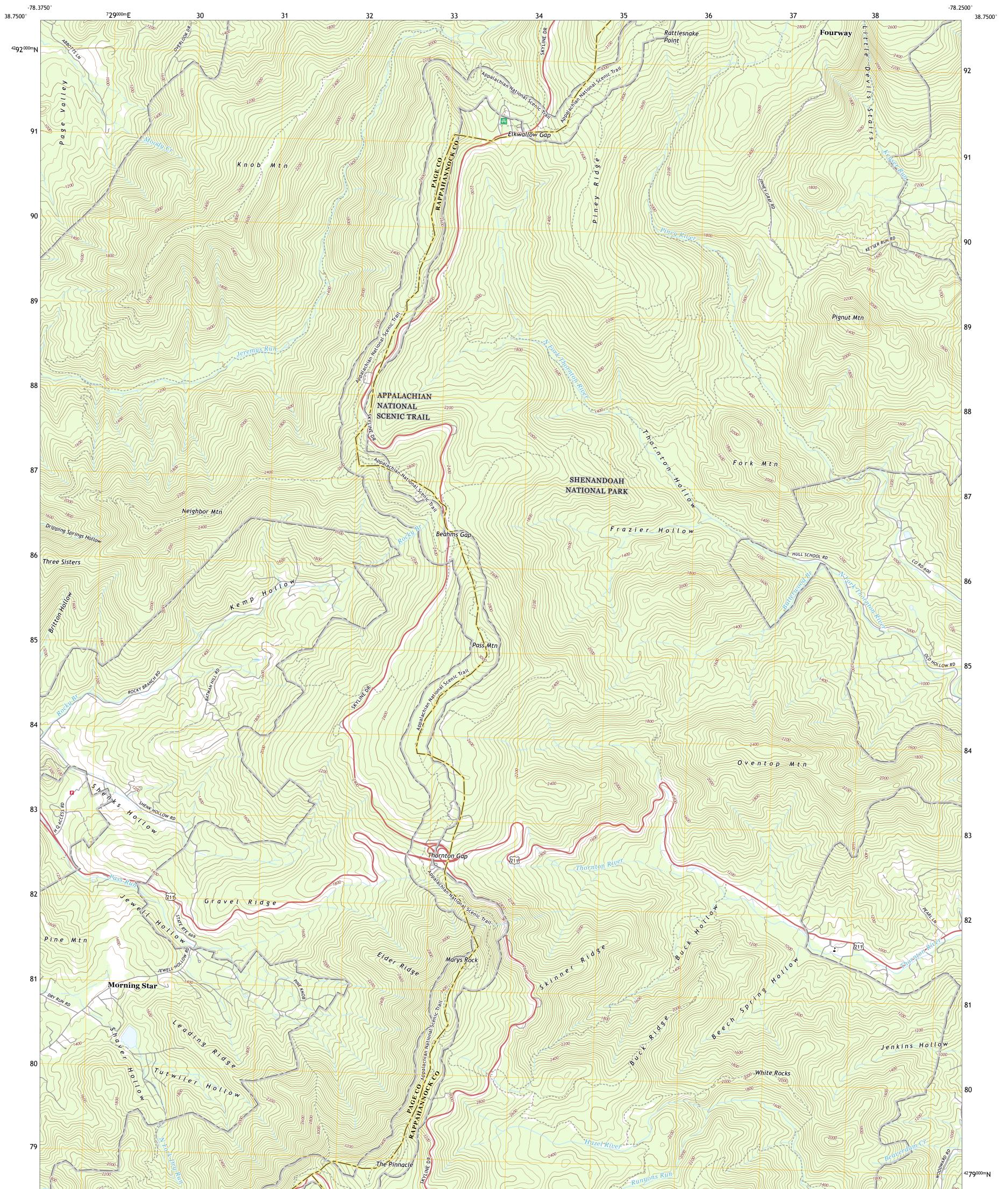





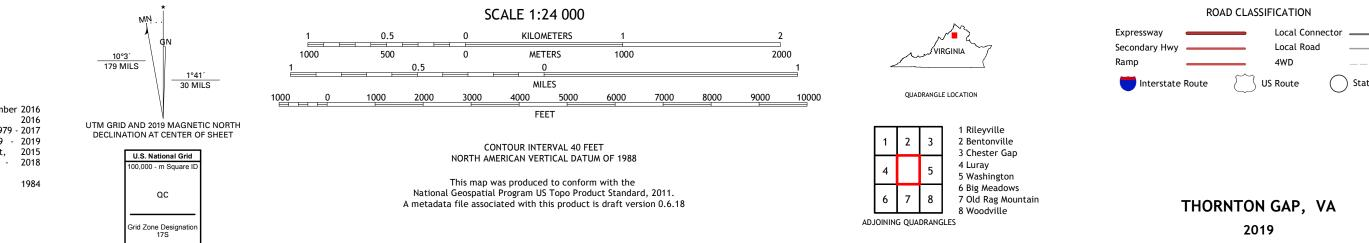
THORNTON GAP QUADRANGLE VIRGINIA 7.5-MINUTE SERIES





Produced by the United States Geological Survey North American Datum of 1983 (NAD83) World Geodetic System of 1984 (WGS84). Projection and 1 000-meter grid:Universal Transverse Mercator, Zone 175 This map is not a legal document. Boundaries may be generalized for this map scale. Private lands within government reservations may not be shown. Obtain permission before entering private lands.

Imagery.... Roads..... Names..... Hydrography..... Contours.. Boundaries... Wetlands Wetlands... ..FWS National Inventory



NSN. 7 6 4 3 0 1 6 4 0 1 1 4 8 NGA REF NO. US GS X 2 4 K 4 4 9 5 8

State Route