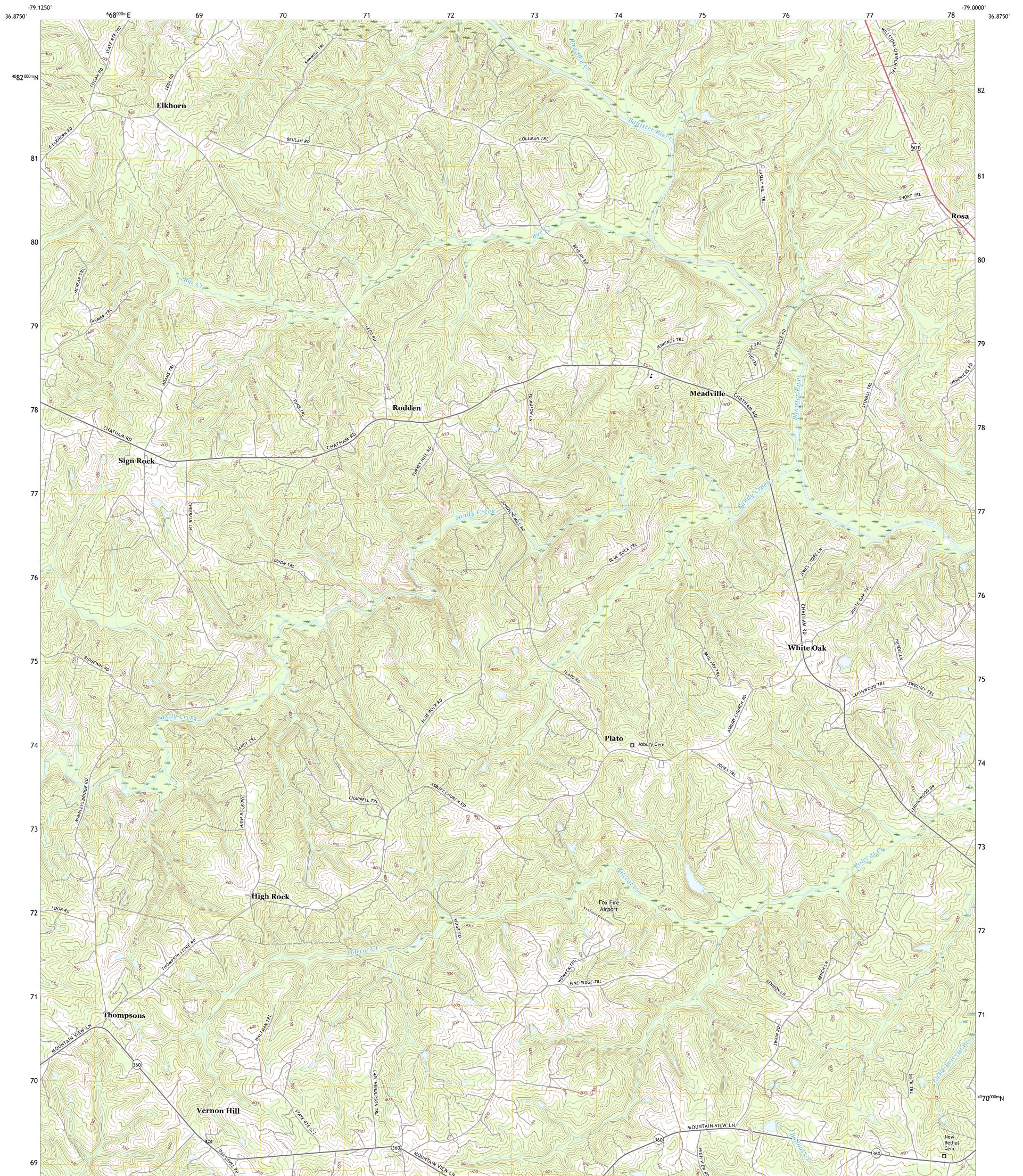
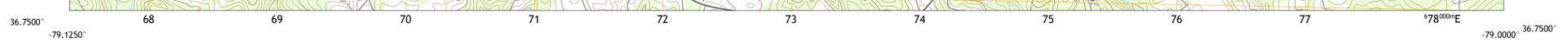


## U.S. DEPARTMENT OF THE INTERIOR U.S. GEOLOGICAL SURVEY



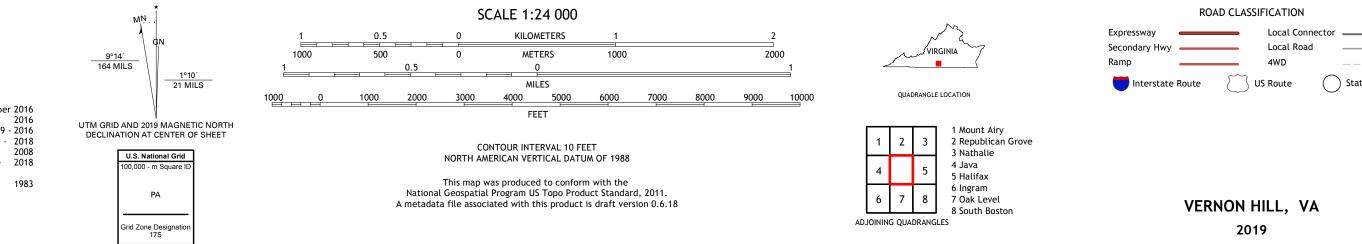
VERNON HILL QUADRANGLE VIRGINIA - HALIFAX COUNTY 7.5-MINUTE SERIES





**Produced by the United States Geological Survey** North American Datum of 1983 (NAD83) World Geodetic System of 1984 (WGS84). Projection and 1 000-meter grid:Universal Transverse Mercator, Zone 17S This map is not a legal document. Boundaries may be generalized for this map scale. Private lands within government reservations may not be shown. Obtain permission before entering private lands.

.....NAIP, June 2016 - September 2016 U.S. Census Bureau, 2016 .....GNIS, 1979 - 2016 .....National Hydrography Dataset, 1899 - 2018 .....National Elevation Dataset, 2008 .....Multiple sources; see metadata file 2017 - 2018 Imagery.... Roads..... Names..... Hydrography..... Contours.... Boundaries... ..FWS National Wetlands Inventory 1982 - 1983 Wetlands...



## NSN. 7 6 4 3 0 1 6 4 0 1 1 5 6 NGA REF NO. US GSX 2 4 K 4 6 8 1 5

State Route