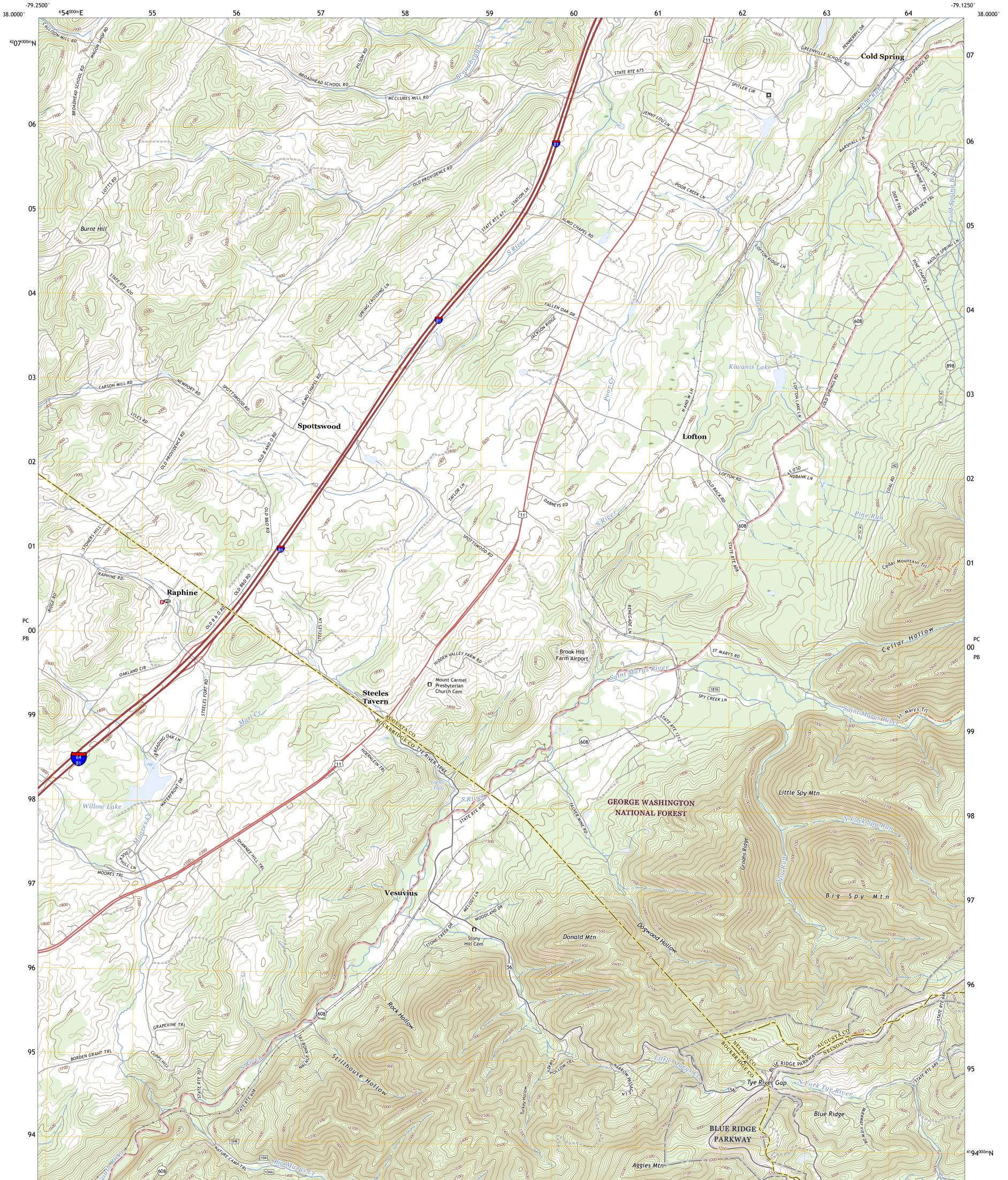


U.S. DEPARTMENT OF THE INTERIOR U.S. GEOLOGICAL SURVEY



UTS STATE

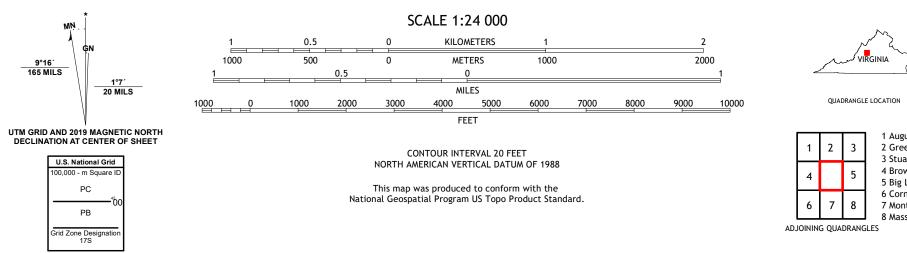
VESUVIUS QUADRANGLE VIRGINIA 7.5-MINUTE SERIES



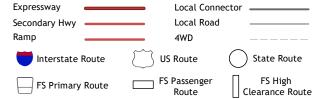


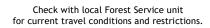
Produced by the United States Geological Survey North American Datum of 1983 (NAD83) World Geodetic System of 1984 (WGS84). Projection and 1 000-meter grid:Universal Transverse Mercator, Zone 175 This map is not a legal document. Boundaries may be generalized for this map scale. Private lands within government reservations may not be shown. Obtain permission before entering private lands.

Imagery.....NAIP, October 2018 - October 2018 Roads.....U.S. Census Bureau, 2016 - 2021 Roads within US Forest Service Lands......FSTopo Data Names..... Hydrography.... Contours..... Boundaries... Wetlands.....FWS National Wetlands Inventory 1982











2022

1 Augusta Springs 2 Greenville 3 Stuarts Draft

4 Brownsburg 5 Big Levels

6 Cornwall

7 Montebello

8 Massies Mill