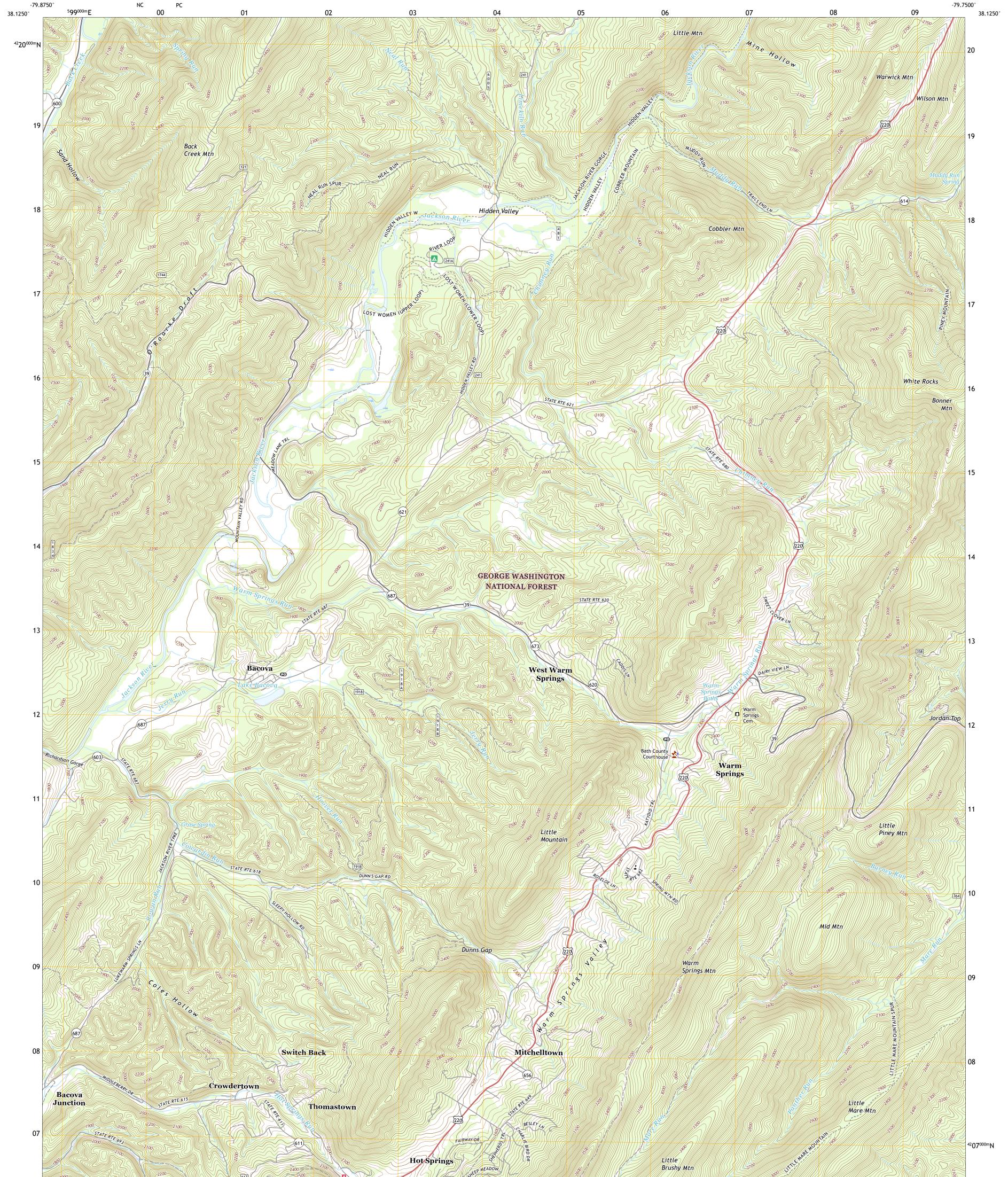





WARM SPRINGS QUADRANGLE VIRGINIA - BATH COUNTY 7.5-MINUTE SERIES





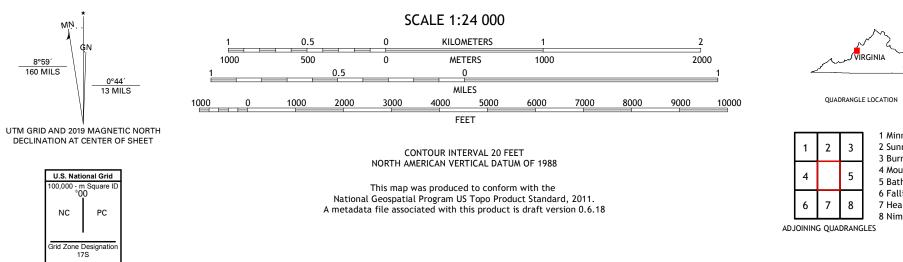
Produced by the United States Geological Survey North American Datum of 1983 (NAD83) World Geodetic System of 1984 (WGS84). Projection and 1 000-meter grid:Universal Transverse Mercator, Zone 175 This map is not a legal document. Boundaries may be generalized for this map scale. Private lands within government reservations may not be shown. Obtain permission before entering private lands.

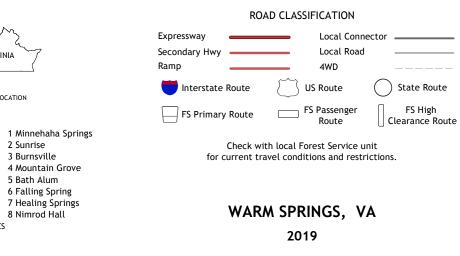


MŅ

NC

8°59′ 160 MILS





VIRGINIA

2 Sunrise

3 Burnsville

5 Bath Alum

6 Falling Spring

8 Nimrod Hall

NSN. 7 6 4 3 0 1 6 4 0 1 1 6 6 NGA REF NO. US GS X 2 4 K 4 7 4 7 5