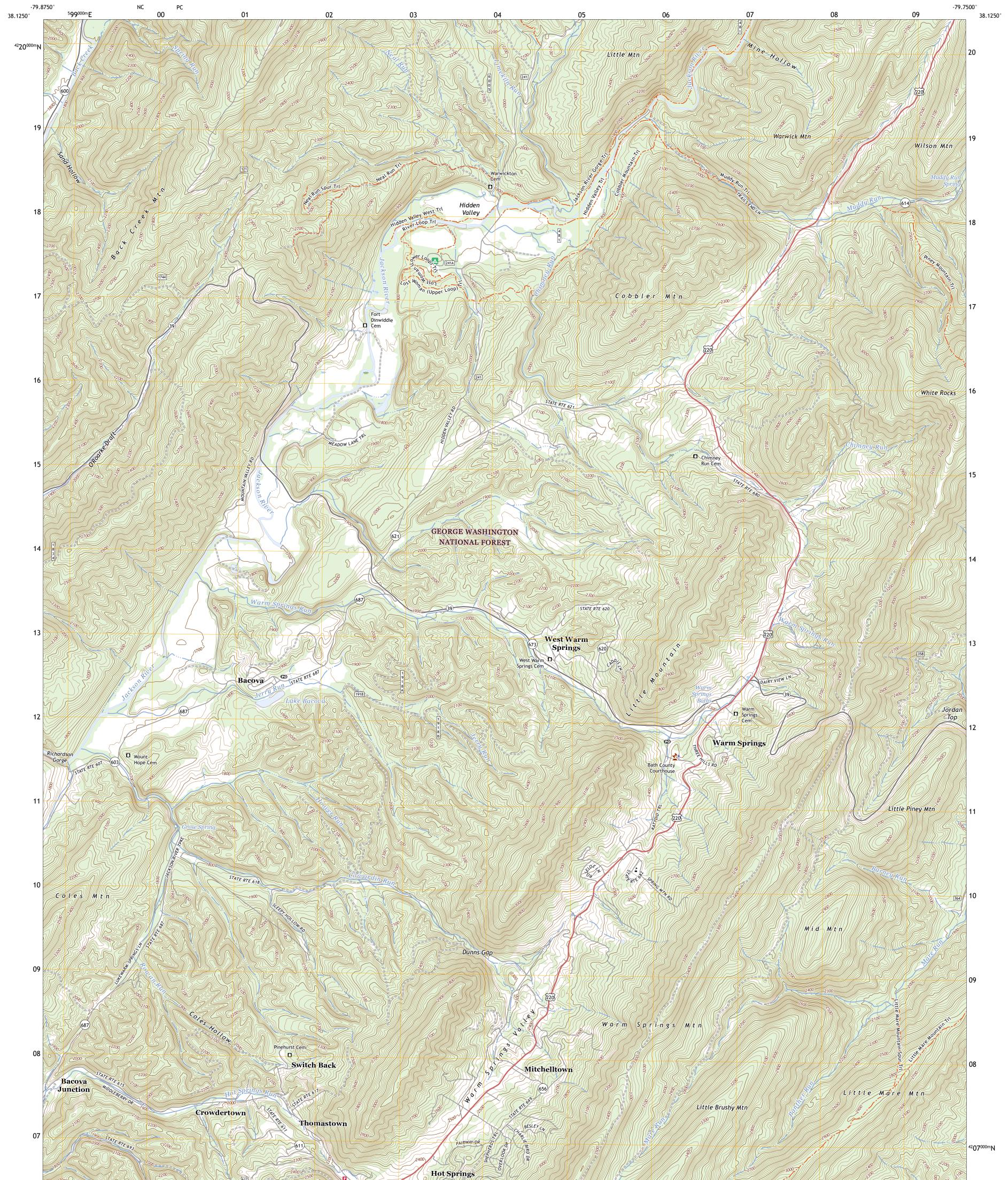


The National Map US Topo

UTS STREET

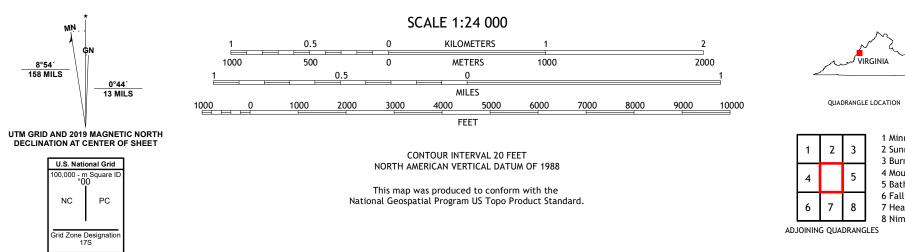
WARM SPRINGS QUADRANGLE VIRGINIA - BATH COUNTY 7.5-MINUTE SERIES





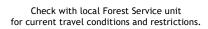
Produced by the United States Geological Survey North American Datum of 1983 (NAD83) World Geodetic System of 1984 (WGS84). Projection and 1 000-meter grid:Universal Transverse Mercator, Zone 175 This map is not a legal document. Boundaries may be generalized for this map scale. Private lands within government reservations may not be shown. Obtain permission before entering private lands.

Imagery..... Roads..... Roads within US ForestNAIP, November 2018 - November 2018U.S. Census Bureau, 2016 Service Lands......FSTopo Data Names..... Hydrography... Contours..... Boundaries.. Wetlands.....FWS National Wetlands 1982 Inventory









1 Minnehaha Springs

4 Mountain Grove

6 Falling Spring 7 Healing Springs 8 Nimrod Hall

2 Sunrise 3 Burnsville

5 Bath Alum

WARM SPRINGS, VA

2022