
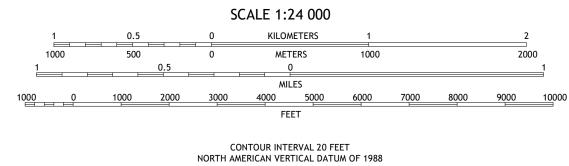


...FWS National Wetlands Inventory 1992 - 2004

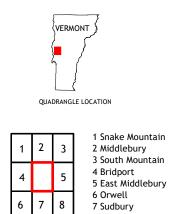
Wetlands....



Grid Zone Designation



This map was produced to conform with the National Geospatial Program US Topo Product Standard.



ADJOINING QUADRANGLES

8 Brandon

