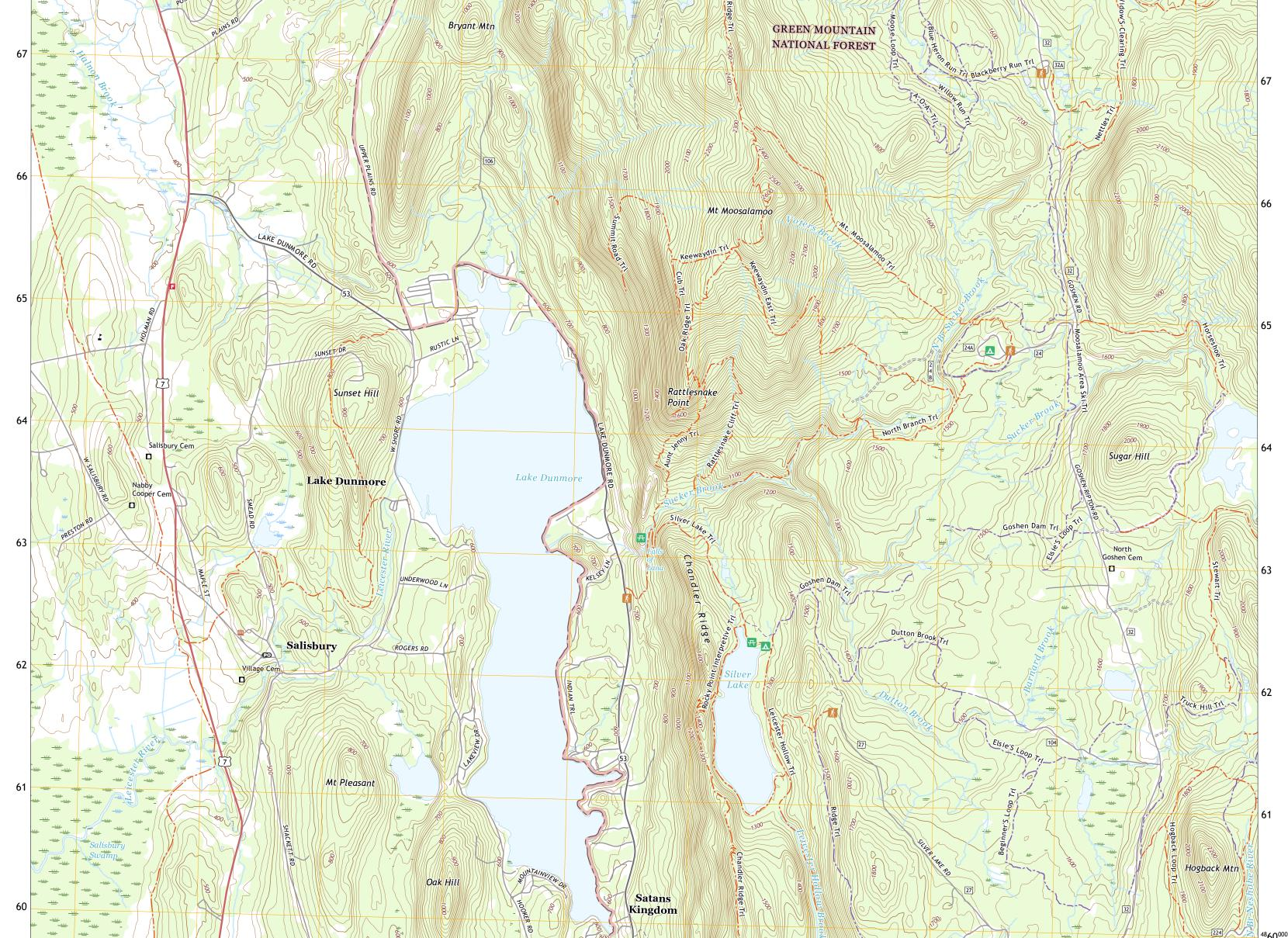


Rice Cem

9

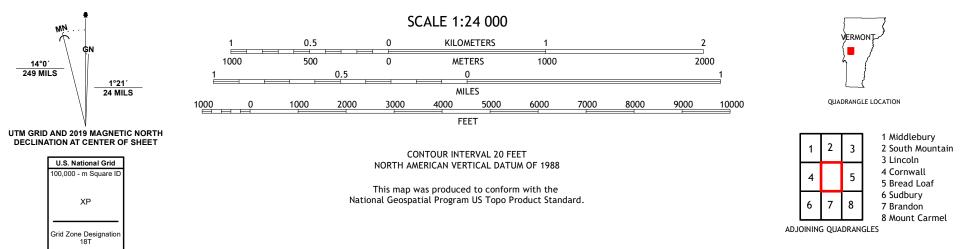
BEAVER POND RD

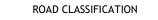




Produced by the United States Geological Survey North American Datum of 1983 (NAD83) World Geodetic System of 1984 (WGS84). Projection and 1 000-meter grid:Universal Transverse Mercator, Zone 18T This map is not a legal document. Boundaries may be generalized for this map scale. Private lands within government reservations may not be shown. Obtain permission before entering private lands.

Imagery.....NAIP, August 2018 - October 2018 Roads.....U.S. Census Bureau, 2016 Roads within US Forest Service Lands......FSTopo Data Names..... Hydrography.... Contours..... Boundaries.... Wetlands......FWS National Wetlands Inventory 1977 - 2004







68

Check with local Forest Service unit for current travel conditions and restrictions.



2021