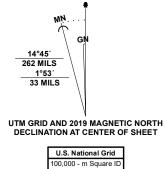
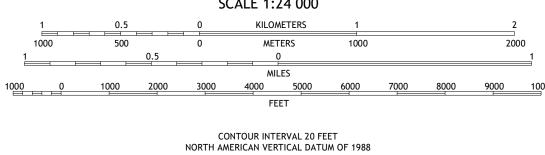




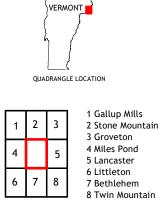
..FWS National Wetlands Inventory 1977 - 2009 Wetlands....



Grid Zone Designation



This map was produced to conform with the National Geospatial Program US Topo Product Standard.



ADJOINING QUADRANGLES

