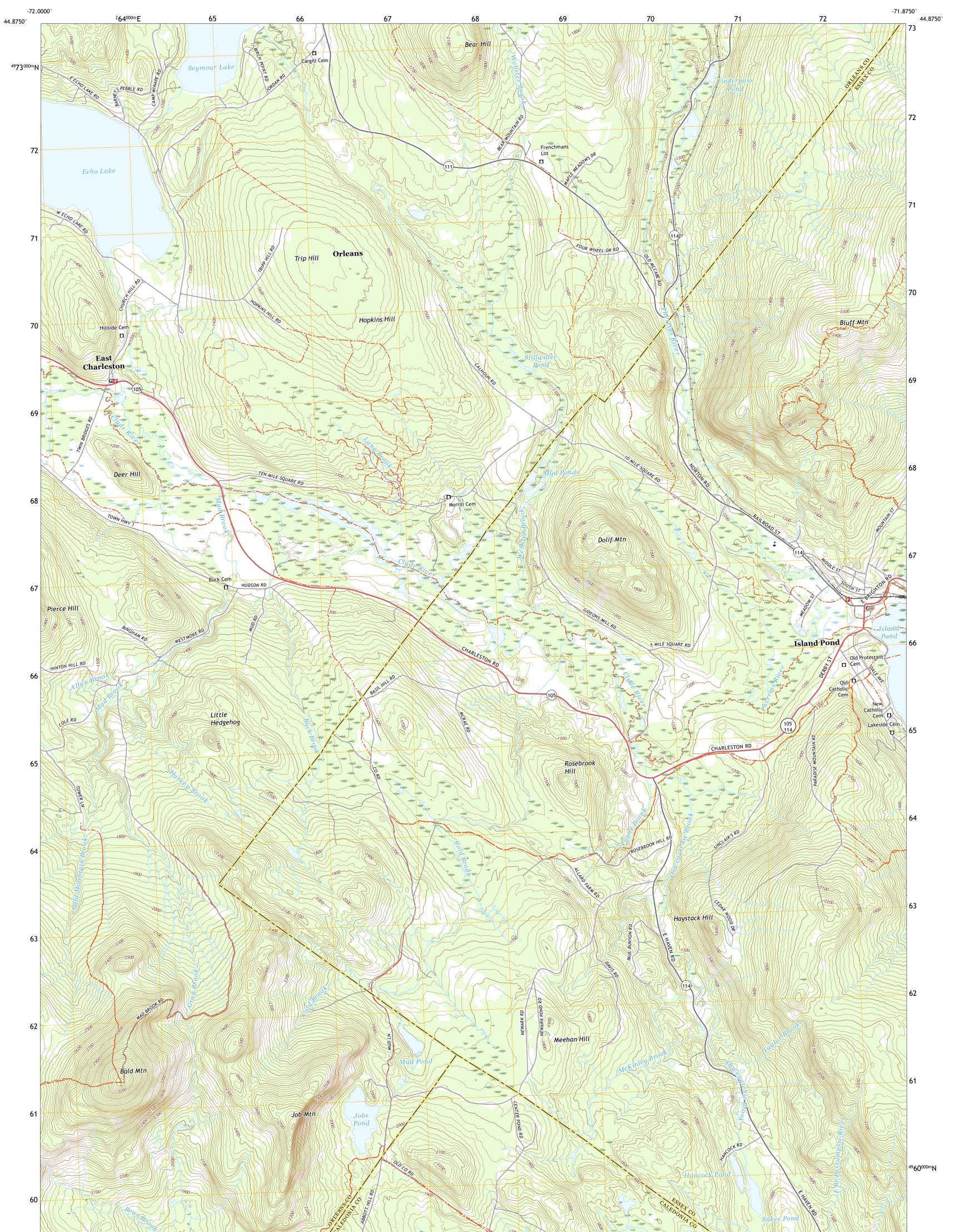





ISLAND POND QUADRANGLE VERMONT 7.5-MINUTE SERIES





Produced by the United States Geological Survey North American Datum of 1983 (NAD83) World Geodetic System of 1984 (WGS84). Projection and 1 000-meter grid:Universal Transverse Mercator, Zone 18T\19T This map is not a legal document. Boundaries may be generalized for this map scale. Private lands within government reservations may not be shown. Obtain permission before entering private lands.



WŅ.

U.S. National Grid 100,000 - m Square ID

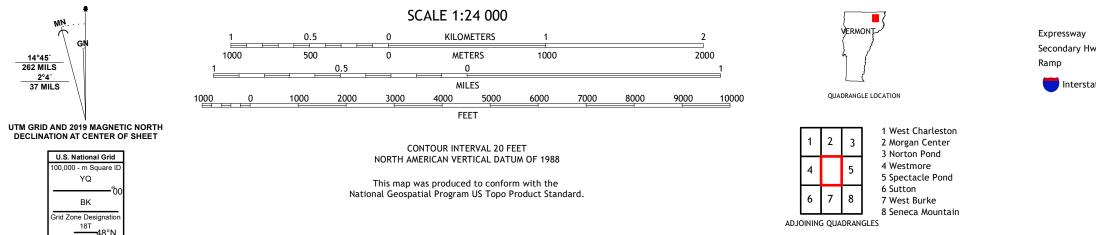
YQ

BK

Grid Zone Designation 18T 19T 48°N

14°45′ 262 MILS

2°4′ 37 MILS





ISLAND POND, VT

2021

## NSN. 7 6 4 3 0 1 6 4 0 1 3 0 5 NGA REF NO. US GSX24 K 2 2 1 5 7