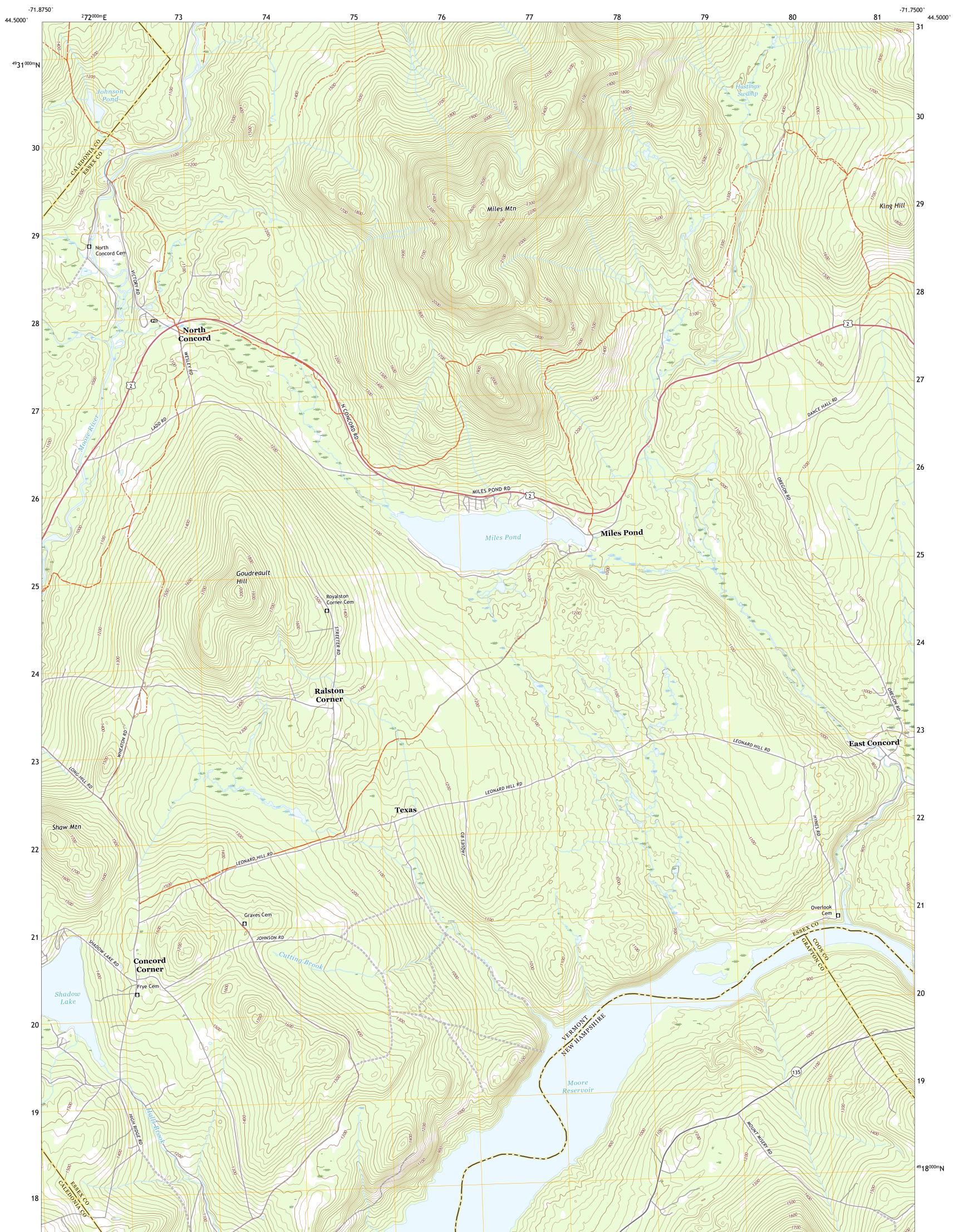



U.S. DEPARTMENT OF THE INTERIOR U.S. GEOLOGICAL SURVEY



MILES POND QUADRANGLE VERMONT - NEW HAMPSHIRE 7.5-MINUTE SERIES





Produced by the United States Geological Survey North American Datum of 1983 (NAD83) World Geodetic System of 1984 (WGS84). Projection and 1 000-meter grid:Universal Transverse Mercator, Zone 19T This map is not a legal document. Boundaries may be generalized for this map scale. Private lands within government reservations may not be shown. Obtain permission before entering private lands.

.....NAIP, January 2019 - January 2019 U.S. Census Bureau, 2016 - 2017GNIS, 1980 - 2018GNIS, 1980 - 2018Autional Hydrography Dataset, 2003 - 2021National Elevation Dataset, 2018Multiple sources; see metadata file 2018 - 2019 Imagery.... Roads..... Names..... Hydrography..... Contours.....Boundaries.....Mul ..FWS National Wetlands Inventory 1977 - 1986 Wetlands....

MN

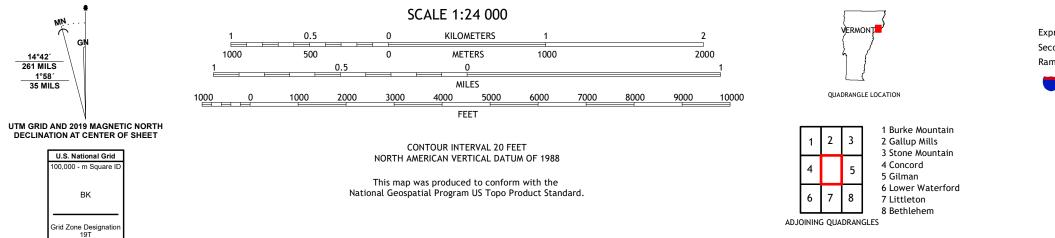
U.S. National Grid 100,000 - m Square ID

BK

Grid Zone Designation 19T

14°42′ 261 MILS

1°58′ 35 MILS







NSN. 7 6 4 3 0 1 6 4 0 1 3 1 6 NGA REF NO. US GSX24 K 2 9 2 4 7