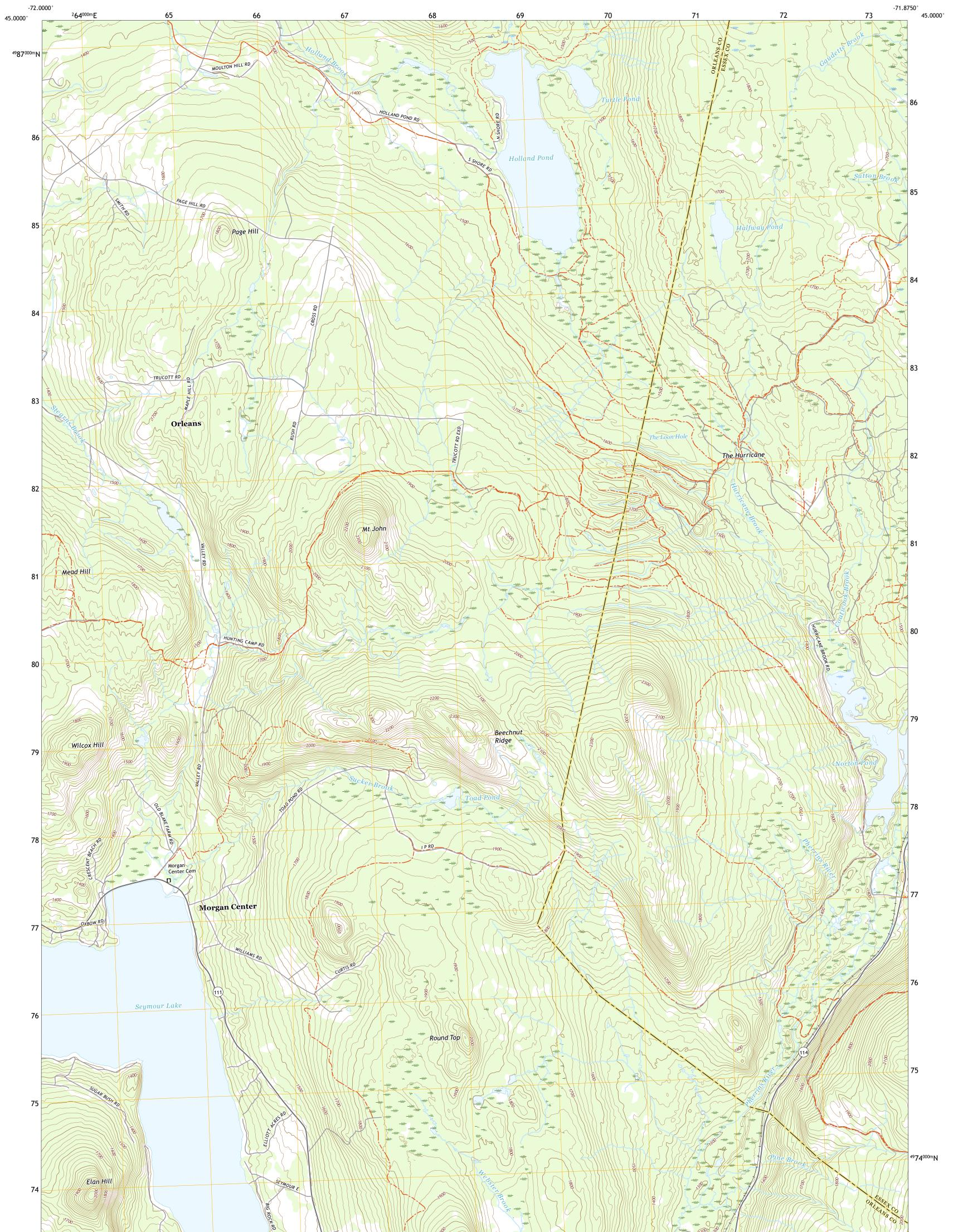
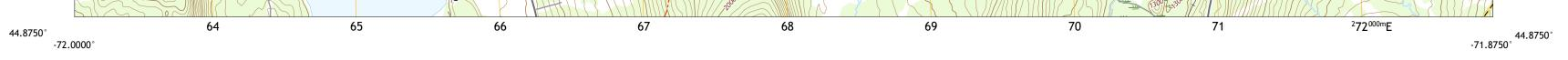


U.S. DEPARTMENT OF THE INTERIOR U.S. GEOLOGICAL SURVEY



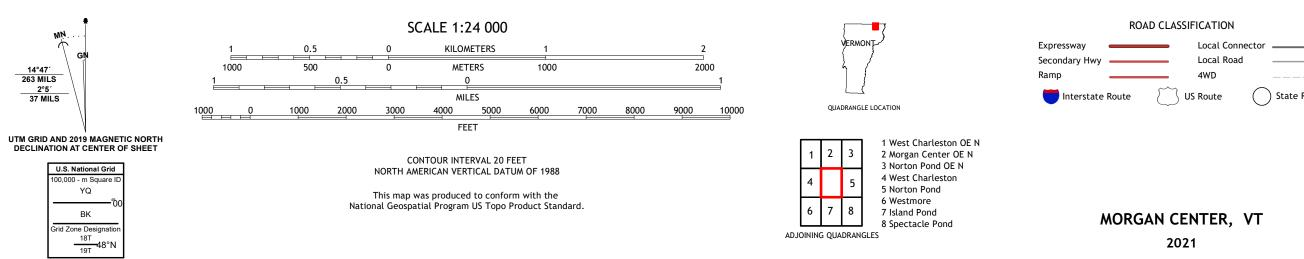
MORGAN CENTER QUADRANGLE VERMONT 7.5-MINUTE SERIES





Produced by the United States Geological Survey North American Datum of 1983 (NAD83) World Geodetic System of 1984 (WGS84). Projection and 1 000-meter grid:Universal Transverse Mercator, Zone 18T\19T This map is not a legal document. Boundaries may be generalized for this map scale. Private lands within government reservations may not be shown. Obtain permission before entering private lands.

.....NAIP, January 2019 - January 2019U.S. Census Bureau, 2016GNIS, 1980 - 2016Autional Hydrography Dataset, 2011 - 2019National Elevation Dataset, 2018Multiple sources; see metadata file 2018 - 2019 Imagery..... Roads...... Names..... ..FWS National Wetlands Inventory 1977 - 2010 Wetlands....



State Route