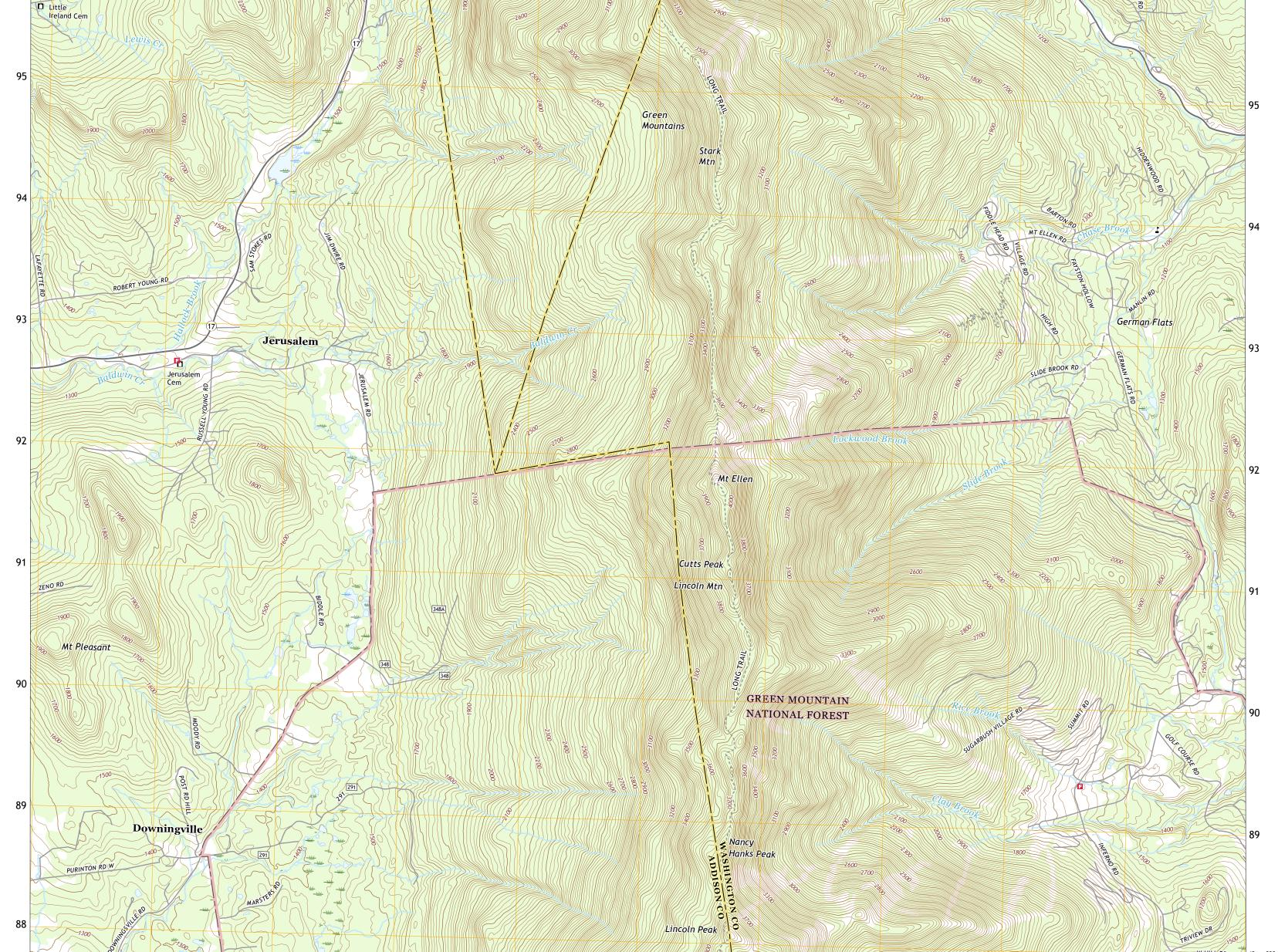


ONG





Produced by the United States Geological Survey North American Datum of 1983 (NAD83) World Geodetic System of 1984 (WGS84). Projection and 1 000-meter grid:Universal Transverse Mercator, Zone 18T This map is not a legal document. Boundaries may be generalized for this map scale. Private lands within government reservations may not be shown. Obtain permission before entering private lands.

96

 Imagery.
 NAIP, August 2016 - October 2016

 Roads.
 U.S.
 Census
 Bureau,
 2017

 Roads within
 US
 Forest
 Service
 Lands.
 FSTopo
 Data

 with
 limited
 Forest
 Service updates, 2015 - 2018

 Names.
 GNIS, 1980 - 2016

 Hydrography.
 National
 Hydrography
 Dataset, 2011 - 2018

 Contours.
 National
 Elevation
 Dataset, 2007

 Boundaries.
 Multiple
 sources;
 see
 metadata
 file
 2016 - 2017


....FWS National Wetlands Inventory 1977 - 2003 Wetlands.....

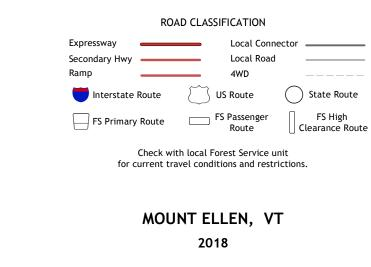
МŅ

XQ

XP

14°22′ 255 MILS





1 Hinesburg 2 Huntington

3 Waterbury 4 Bristol

5 Waitsfield

7 Lincoln

8 Warren

6 South Mountain

XP

99

98

97

96

