
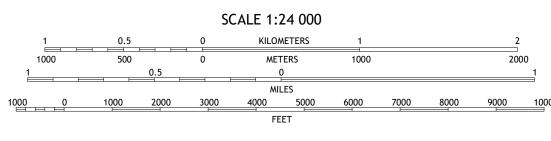


Wetlands....

..FWS National Wetlands Inventory 1977 - 1986

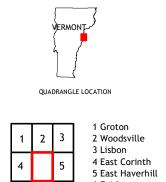


72°W



CONTOUR INTERVAL 20 FEET NORTH AMERICAN VERTICAL DATUM OF 1988

This map was produced to conform with the National Geospatial Program US Topo Product Standard.



ADJOINING QUADRANGLES

6 Fairlee 7 Piermont

8 Warren

