
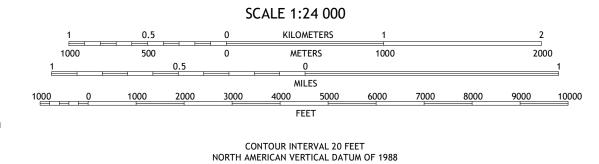


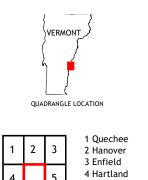
..FWS National Wetlands Inventory 1985 - 1987



Grid Zone Designation



This map was produced to conform with the National Geospatial Program US Topo Product Standard.



ADJOINING QUADRANGLES

5 North Grantham

6 Windsor 7 Claremont North

8 Grantham



