
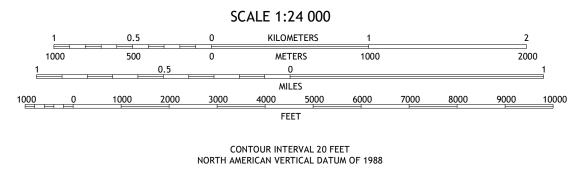


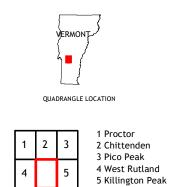
..FWS National Wetlands Inventory 1994 - 2004



Grid Zone Designation



This map was produced to conform with the National Geospatial Program US Topo Product Standard.



ADJOINING QUADRANGLES

6 Middletown Springs 7 Wallingford

8 Mount Holly





