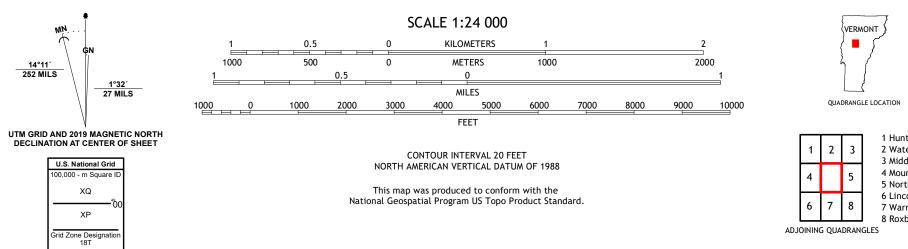
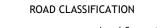
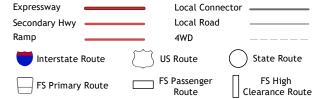


Produced by the United States Geological Survey North American Datum of 1983 (NAD83) World Geodetic System of 1984 (WGS84). Projection and 1 000-meter grid:Universal Transverse Mercator, Zone 18T This map is not a legal document. Boundaries may be generalized for this map scale. Private lands within government reservations may not be shown. Obtain permission before entering private lands.

Imagery.....NAIP, January 2019 - January 2019 Roads.....U.S. Census Bureau, 2016 Roads within US Forest Service Lands......FSTopo Data us Forest Service Lands.....F310p0 Data with limited Forest Service updates, 2015 ......GNIS, 1980 - 2020 .....National Hydrography Dataset, 2011 - 2019 .....National Elevation Dataset, 2007 .....Multiple sources; see metadata file 2017 - 2019 Names..... Hydrography.... Contours..... Boundaries... Wetlands.....FWS Inventory 1977 National Wetlands







Check with local Forest Service unit for current travel conditions and restrictions.

1 Huntington

2 Waterbury

3 Middlesex

4 Mount Ellen 5 Northfield

6 Lincoln 7 Warren

8 Roxbury



## NSN. 7 6 4 3 0 1 6 4 0 1 4 1 3 0GS X 2 4 K 4 7 1 8 4