

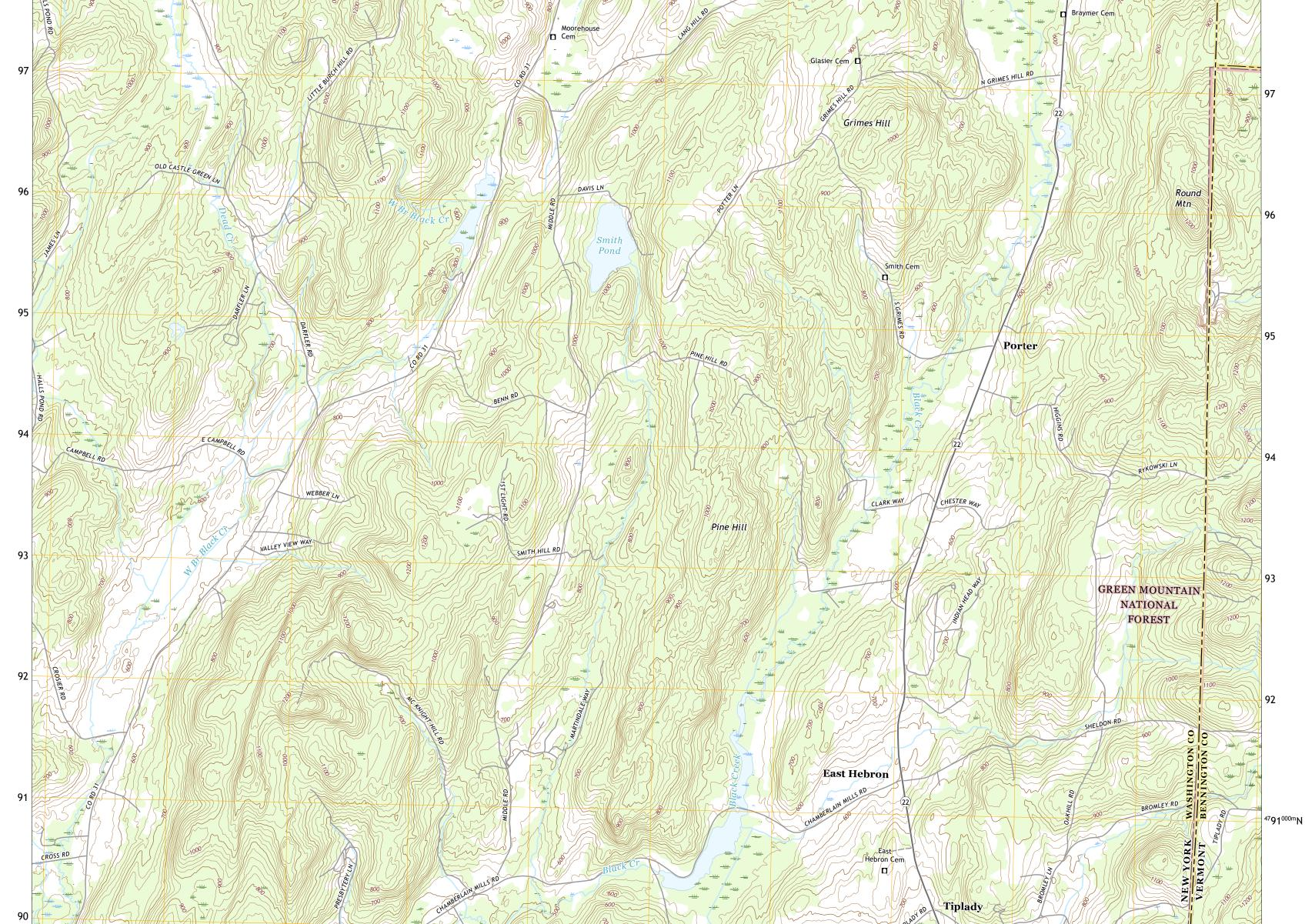


Burch Cem BURCH H 99 Slateville North Hebron 98

XP

XN

99





Produced by the United States Geological Survey North American Datum of 1983 (NAD83) World Geodetic System of 1984 (WGS84). Projection and 1 000-meter grid:Universal Transverse Mercator, Zone 18T This map is not a legal document. Boundaries may be generalized for this map scale. Private lands within government reservations may not be shown. Obtain permission before entering private lands.

 Imagery......NAIP, May 2015 - October 2016

 Roads.....U.S. Census Bureau, 2016 - 2017

 Roads within US Forest Service Lands......FSTopo Data

 with limited Forest Service updates, 2015

 Names......GNIS, 1980 - 2017

 Hydrography

 National

 Hydrography

 National

 Roads


.....National Hydrography Dataset, 2002 - 2018 .....National Elevation Dataset, 2014 .....Multiple sources; see metadata file 2016 - 2017 Hydrography..... Contours.. Boundaries.... ...FWS National Wetlands Inventory 1986 - 2004 Wetlands....

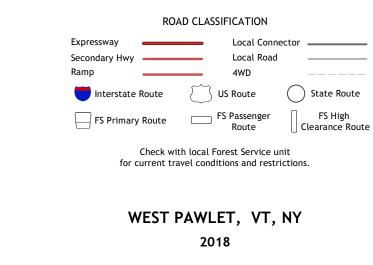
MN

XP

XN

13°56′ 248 MILS





1 Fort Ann

2 Granville

3 Wells 4 Hartford

5 Pawlet

7 Salem

6 Cossayuna

8 West Rupert

