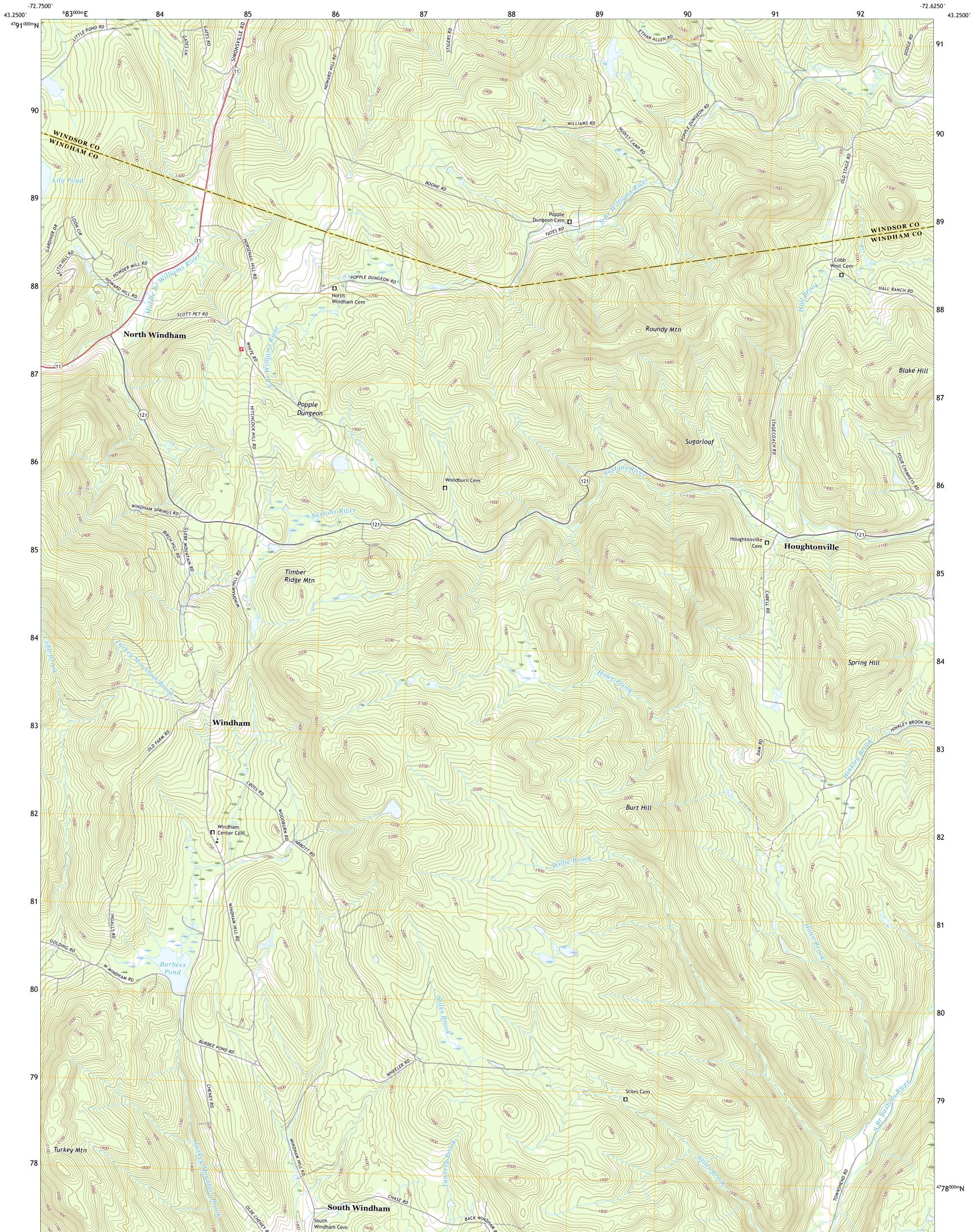
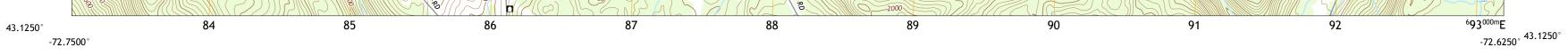




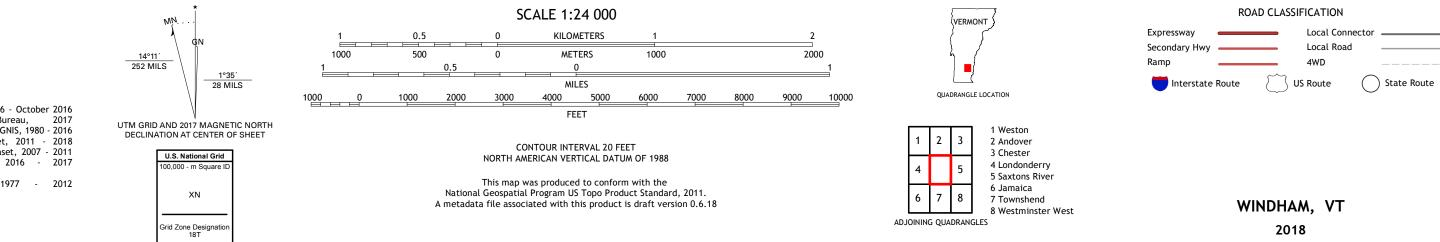
WINDHAM QUADRANGLE VERMONT 7.5-MINUTE SERIES





Produced by the United States Geological Survey North American Datum of 1983 (NAD83) World Geodetic System of 1984 (WGS84). Projection and 1 000-meter grid:Universal Transverse Mercator, Zone 18T This map is not a legal document. Boundaries may be generalized for this map scale. Private lands within government reservations may not be shown. Obtain permission before entering private lands.

Imagery.......NAIP, August 2016 - October 2016Roads......U.S. Census Bureau, 2017Names......GNIS, 1980 - 2016Hydrography......GNIS, 1980 - 2016Hydrography.....National Hydrography Dataset, 2011 - 2018Contours.....National Elevation Dataset, 2007 - 2011Boundaries.....Multiple sources; see metadata file 2016 - 2017Wetlands.....FWS National Wetlands Inventory 1977 - 2012



NSN. 7 6 4 3 0 1 6 4 0 1 4 2 6 NGA REF NO. US GSX 2 4 K 4 9 4 0 6