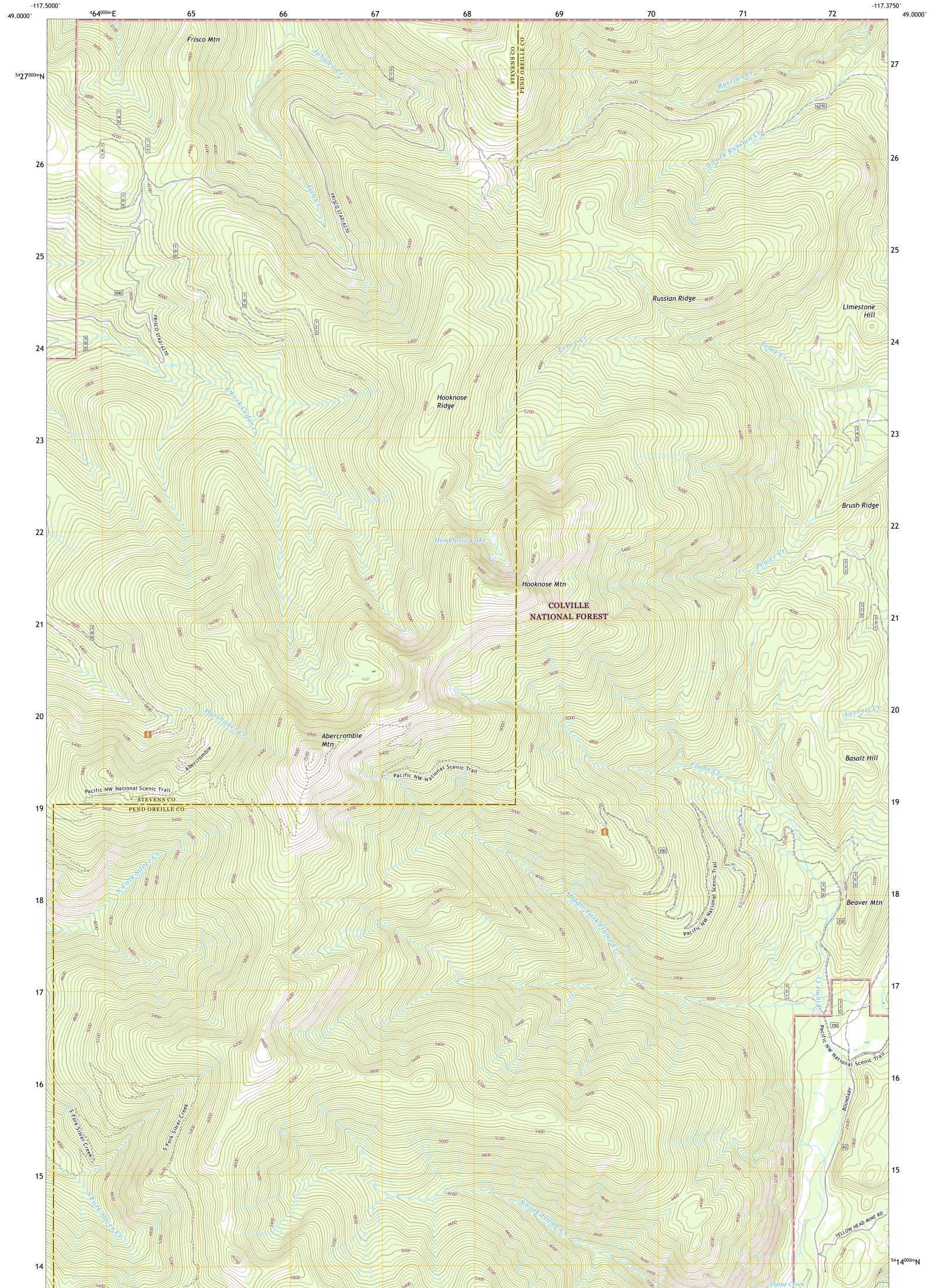
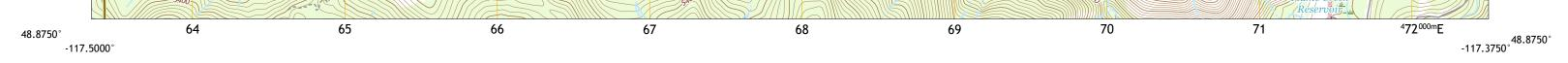


The National Map US Topo

UTS STREET

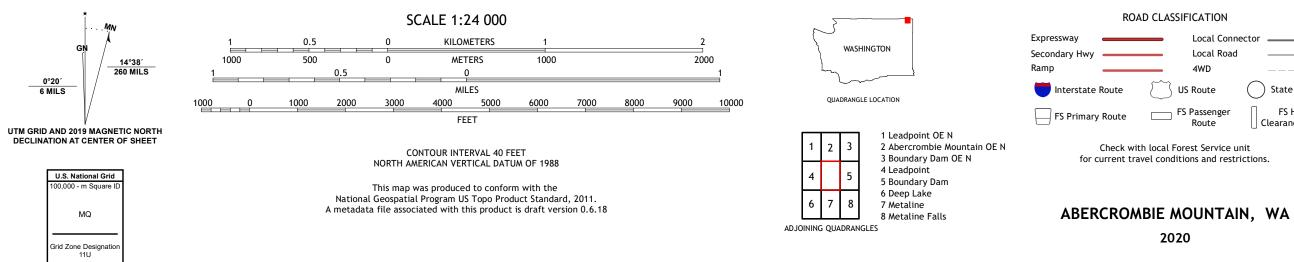
ABERCROMBIE MOUNTAIN QUADRANGLE WASHINGTON 7.5-MINUTE SERIES





Produced by the United States Geological Survey North American Datum of 1983 (NAD83) World Geodetic System of 1984 (WGS84). Projection and 1 000-meter grid:Universal Transverse Mercator, Zone 11U This map is not a legal document. Boundaries may be generalized for this map scale. Private lands within government reservations may not be shown. Obtain permission before entering private lands.

......NAIP, October 2015 - January 2016 Imagery..... Roads.....



NSN. 7643016401420 NGA REF NO. US GS X 24 K 46

ROAD CLASSIFICATION

US Route

2020

FS Passenger

Local Connector

State Route

FS High Clearance Route

Local Road

4WD

Route