


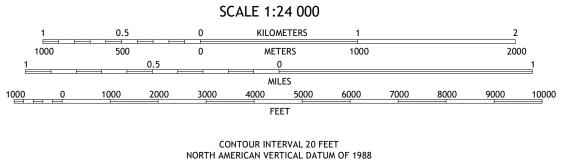


Wetlands



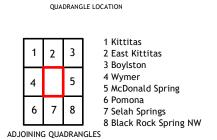
GS

Grid Zone Designation



This map was produced to conform with the National Geospatial Program US Topo Product Standard, 2011. A metadata file associated with this product is draft version 0.6.18





Local Connector —

State Route

Local Road

4WD

US Route

Secondary Hwy -

Interstate Route

Ramp