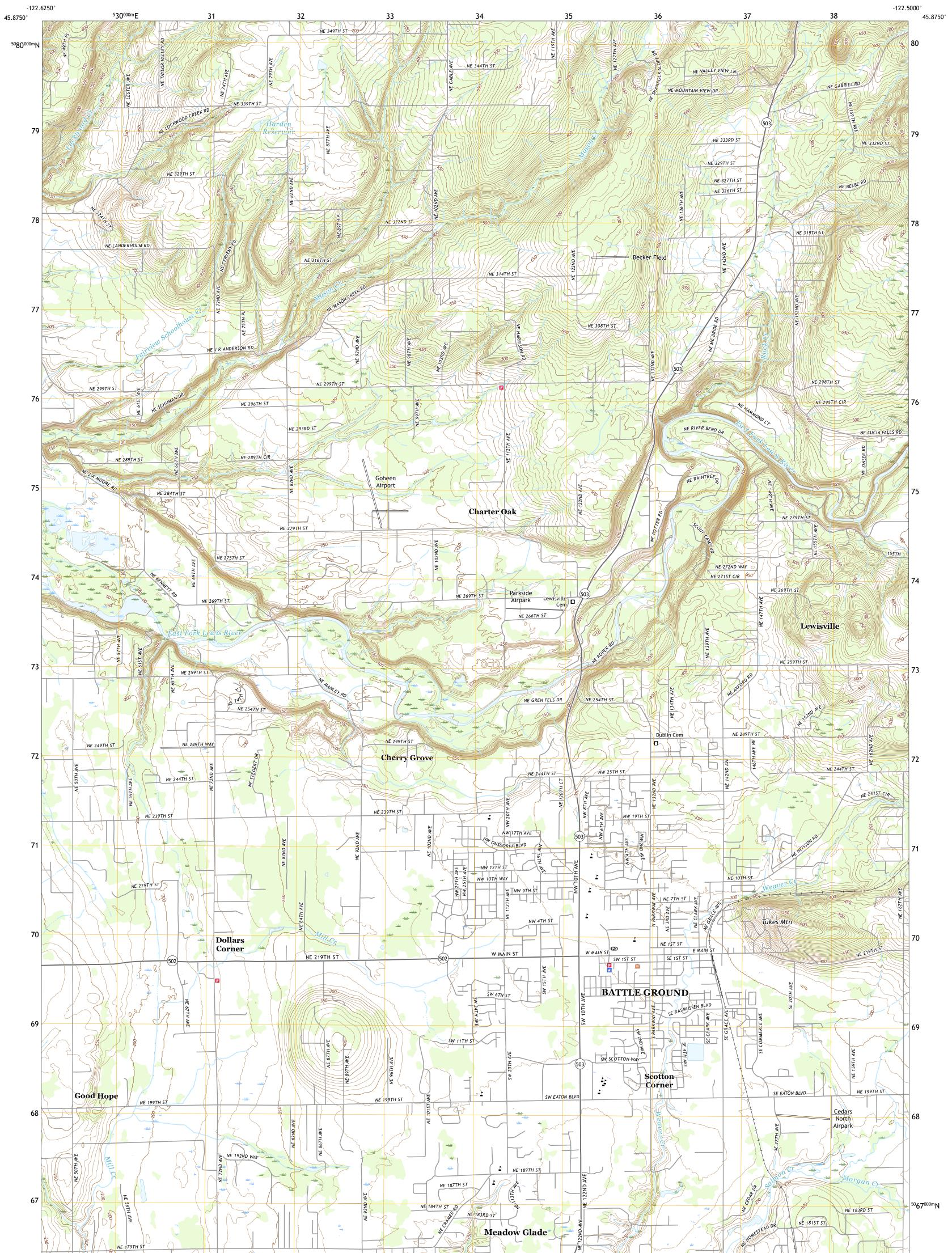
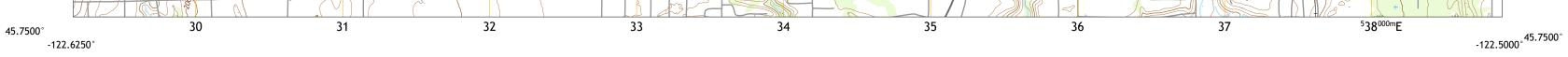




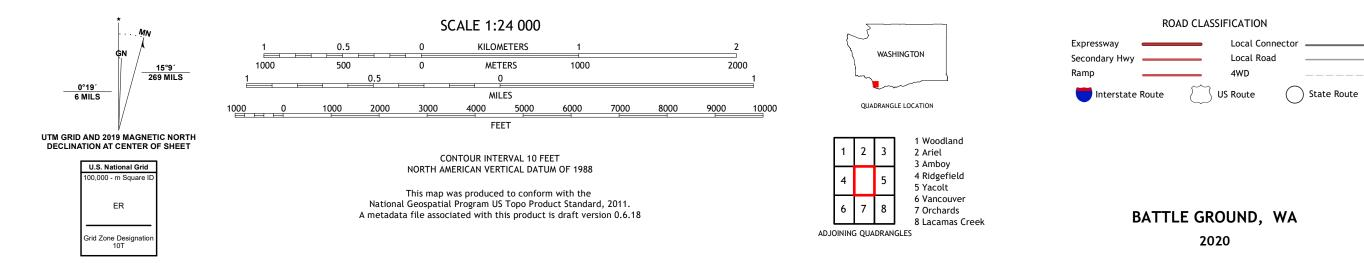
BATTLE GROUND QUADRANGLE WASHINGTON - CLARK COUNTY 7.5-MINUTE SERIES





Produced by the United States Geological Survey North American Datum of 1983 (NAD83) World Geodetic System of 1984 (WGS84). Projection and 1 000-meter grid:Universal Transverse Mercator, Zone 10T This map is not a legal document. Boundaries may be generalized for this map scale. Private lands within government reservations may not be shown. Obtain permission before entering private lands.

Imagery......NAIP, July 2015 - November 2015Roads......Disconsister and the second seco



NSN. 7643016401492 NGA REF NO. USGSX24K69277