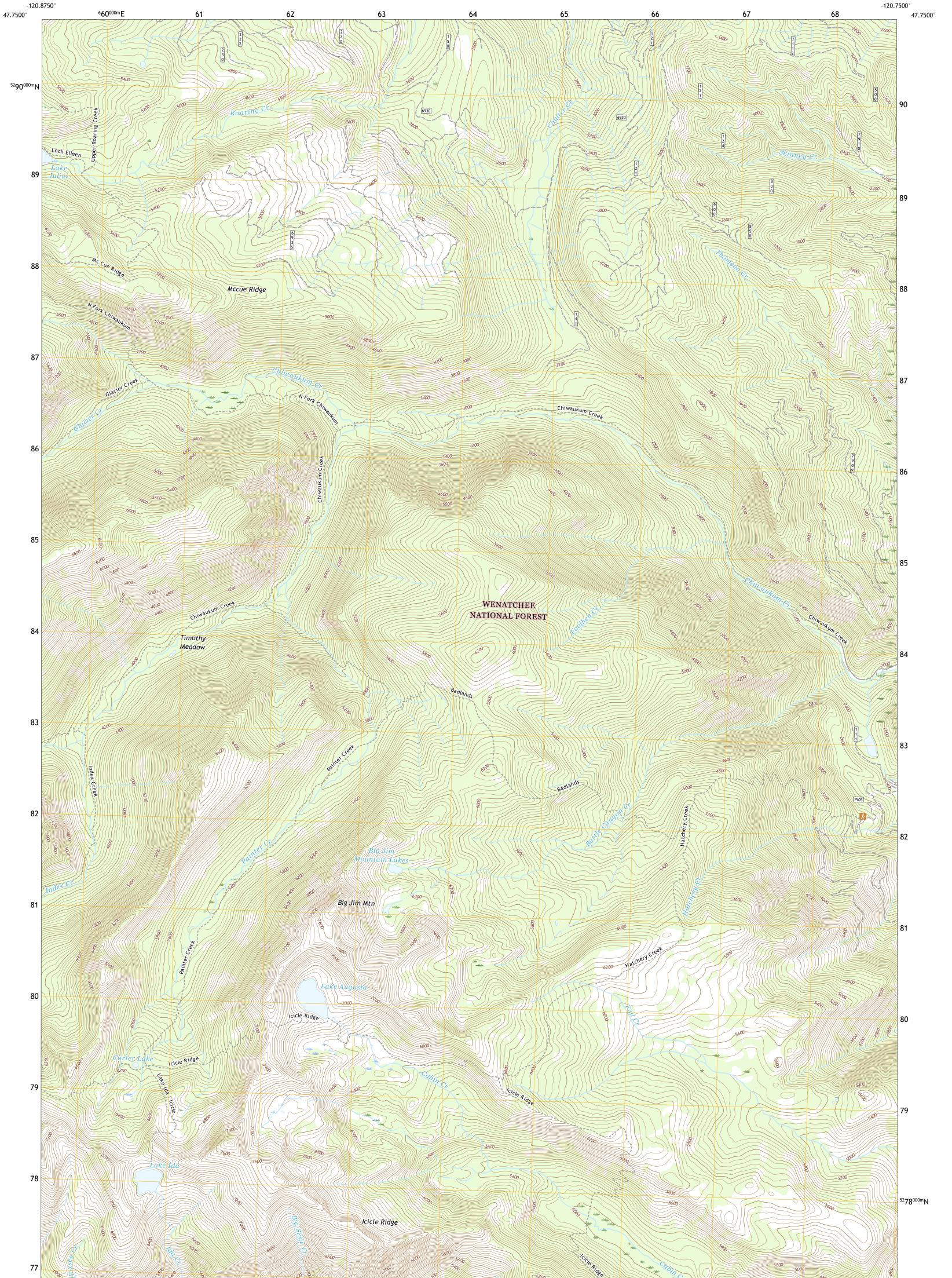




ULSI SERVES

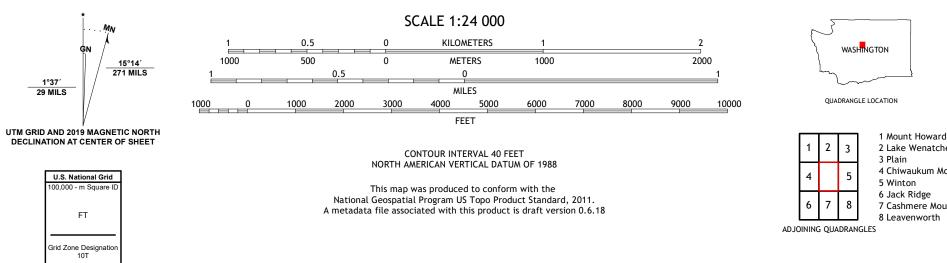
BIG JIM MOUNTAIN QUADRANGLE WASHINGTON - CHELAN COUNTY 7.5-MINUTE SERIES

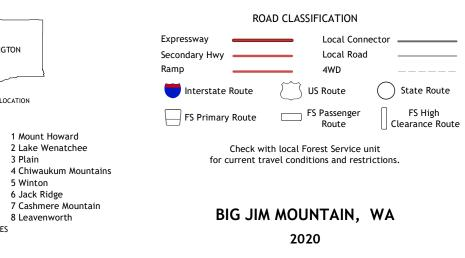




Produced by the United States Geological Survey North American Datum of 1983 (NAD83) World Geodetic System of 1984 (WGS84). Projection and 1 000-meter grid:Universal Transverse Mercator, Zone 10T This map is not a legal document. Boundaries may be generalized for this map scale. Private lands within government reservations may not be shown. Obtain permission before entering private lands.

Imagery	NAIP, July 2015 - November 2015				
Roads	U.S.	Census	Bureau,	Not Ava	ilable
Roads within US Forest	Service La	nds		FSTopo	Data
	with li	mited Fo	rest Service	e updates,	2013
Names				.GNIS,	1979
Hydrography	National	Hydrogra	phy Datase	et, 1899 -	2019
Contours	Na	ational	Elevation	Dataset,	1999
BoundariesMultiple	sources;	see	metadata	file	2019
Public Land Survey System				BLM,	2019
WetlandsFWS	National	Wetland	ls Inve	entory	1984





NSN. 7643016401524 NGA REF NO. USGSX24K3747