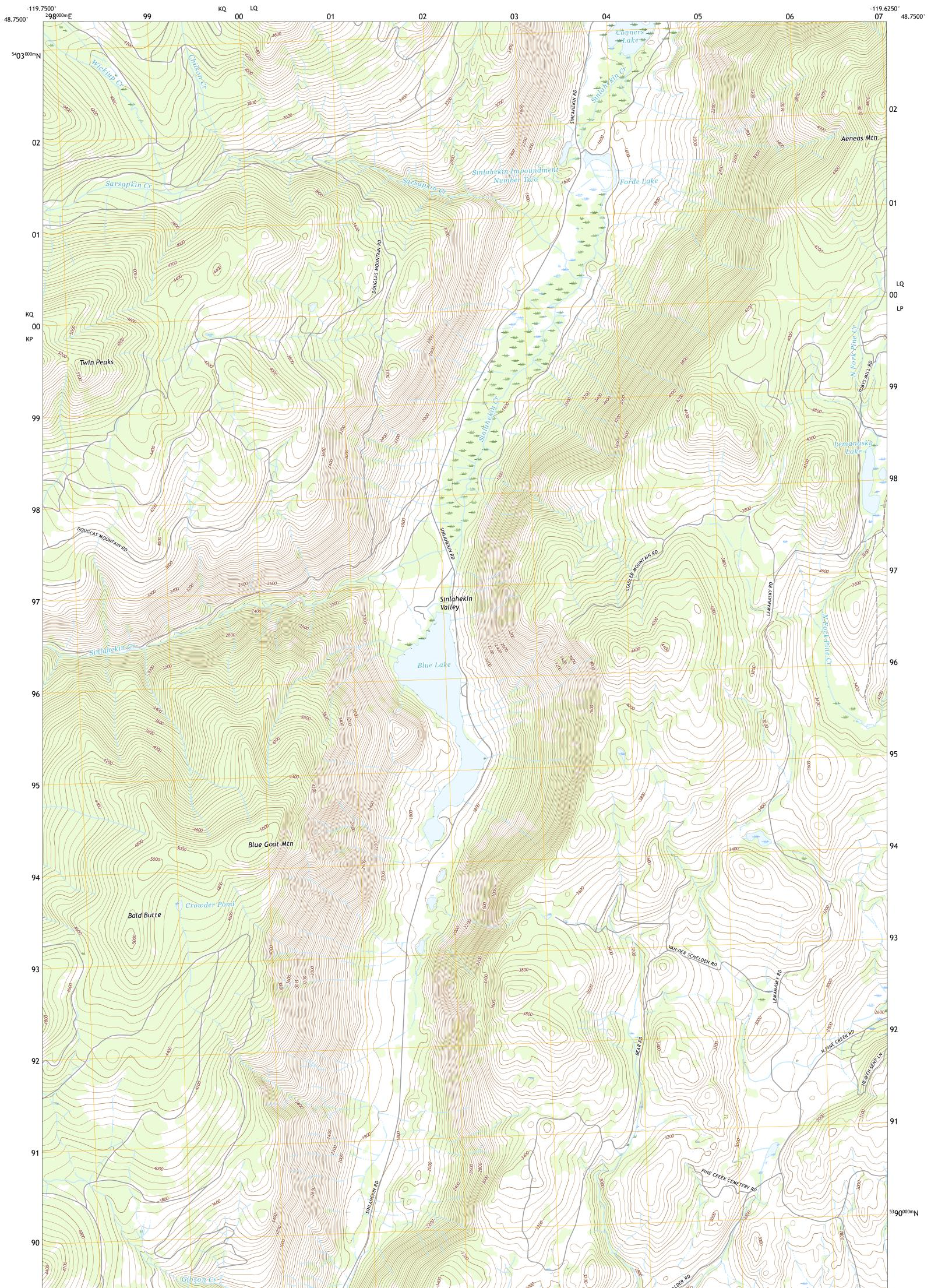
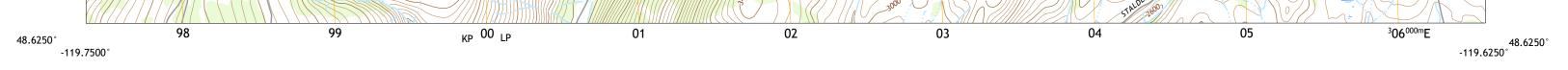




BLUE GOAT MOUNTAIN QUADRANGLE WASHINGTON - OKANOGAN COUNTY 7.5-MINUTE SERIES





Produced by the United States Geological Survey North American Datum of 1983 (NAD83) World Geodetic System of 1984 (WGS84). Projection and 1 000-meter grid:Universal Transverse Mercator, Zone 11U This map is not a legal document. Boundaries may be generalized for this map scale. Private lands within government reservations may not be shown. Obtain permission before entering private lands.

 Imagery......NAIP, July 2015 - January 2016

 Roads......NAIP, July 2015 - January 2016

 Roads......Naional Bureau, 2016

 Names......GNIS, 1979 - 2018

 Hydrography......Say

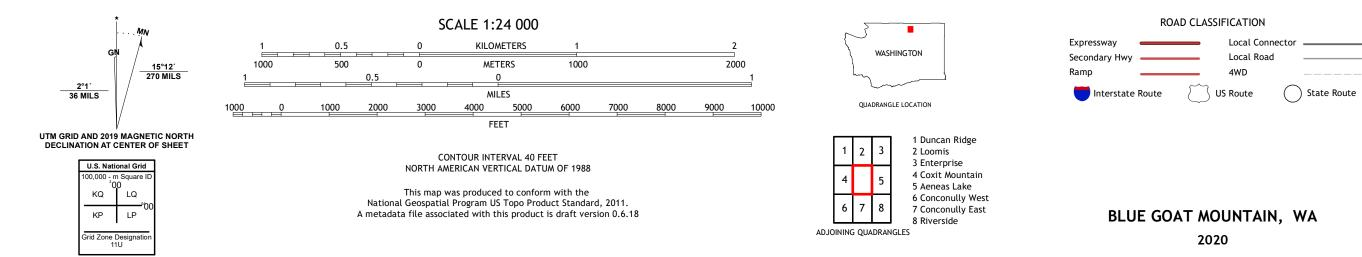
 National Hydrography Dataset, 1899 - 2019

 Contours......National Elevation Dataset, 1999

 Boundaries......Multiple sources; see metadata file 2017 - 2018

 Public Land Survey System........BLM, 2019

 Wetlands.......FWS National Wetlands Inventory 1983



NSN. 7 6 4 3 0 1 6 4 0 1 5 5 0 NGA REF NO. US GS X 2 4 K 4 4 9 5