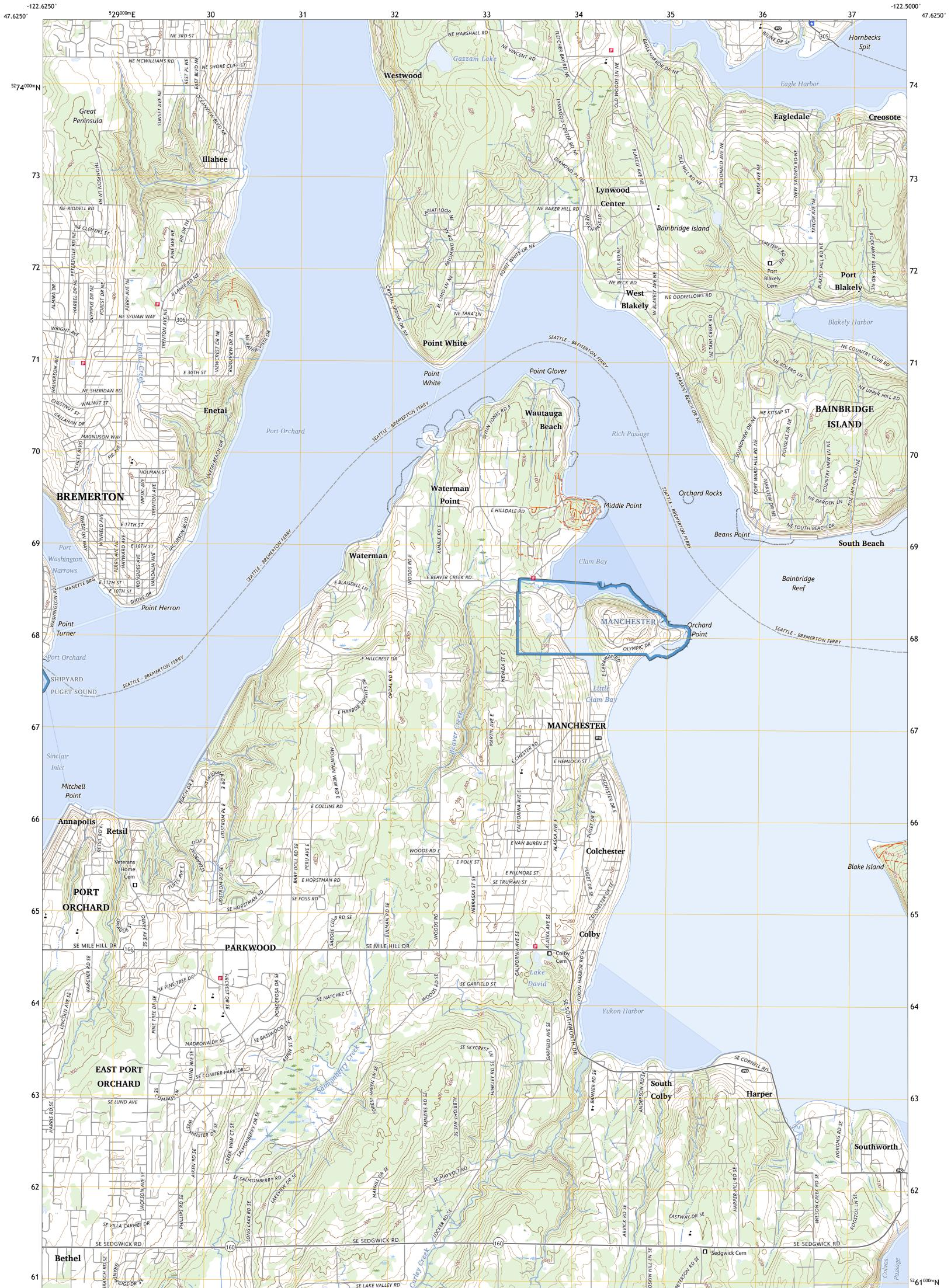
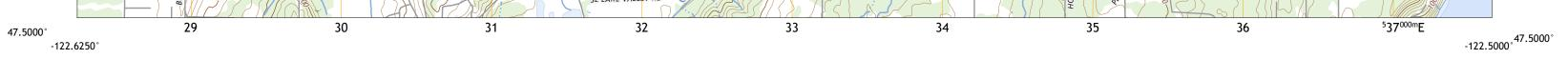




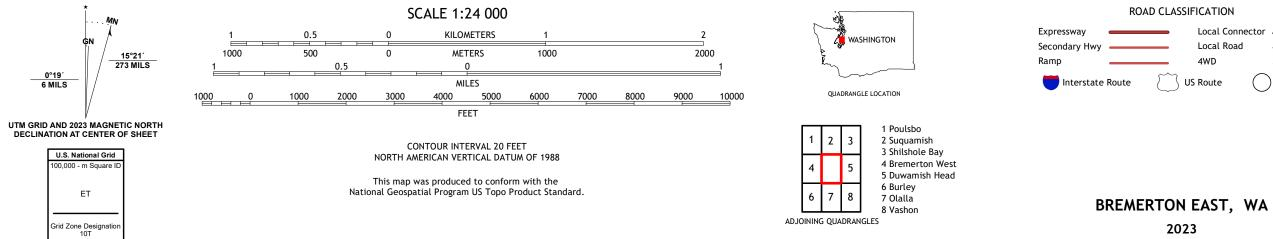
BREMERTON EAST QUADRANGLE WASHINGTON - KITSAP COUNTY 7.5-MINUTE SERIES





Produced by the United States Geological Survey North American Datum of 1983 (NAD83) World Geodetic System of 1984 (WGS84). Projection and 1 000-meter grid: Universal Transverse Mercator, Zone 10T This map is not a legal document. Boundaries may be generalized for this map scale. Private lands within government reservations may not be shown. Obtain permission before entering private lands.

Imagery.... Roads..... ...NAIP, August 2017 - November 2017 Names.....



ROAD CLASSIFICATION Local Connector 🗕 Local Road _____ 4WD US Route State Route 🛑 Interstate Route

2023

