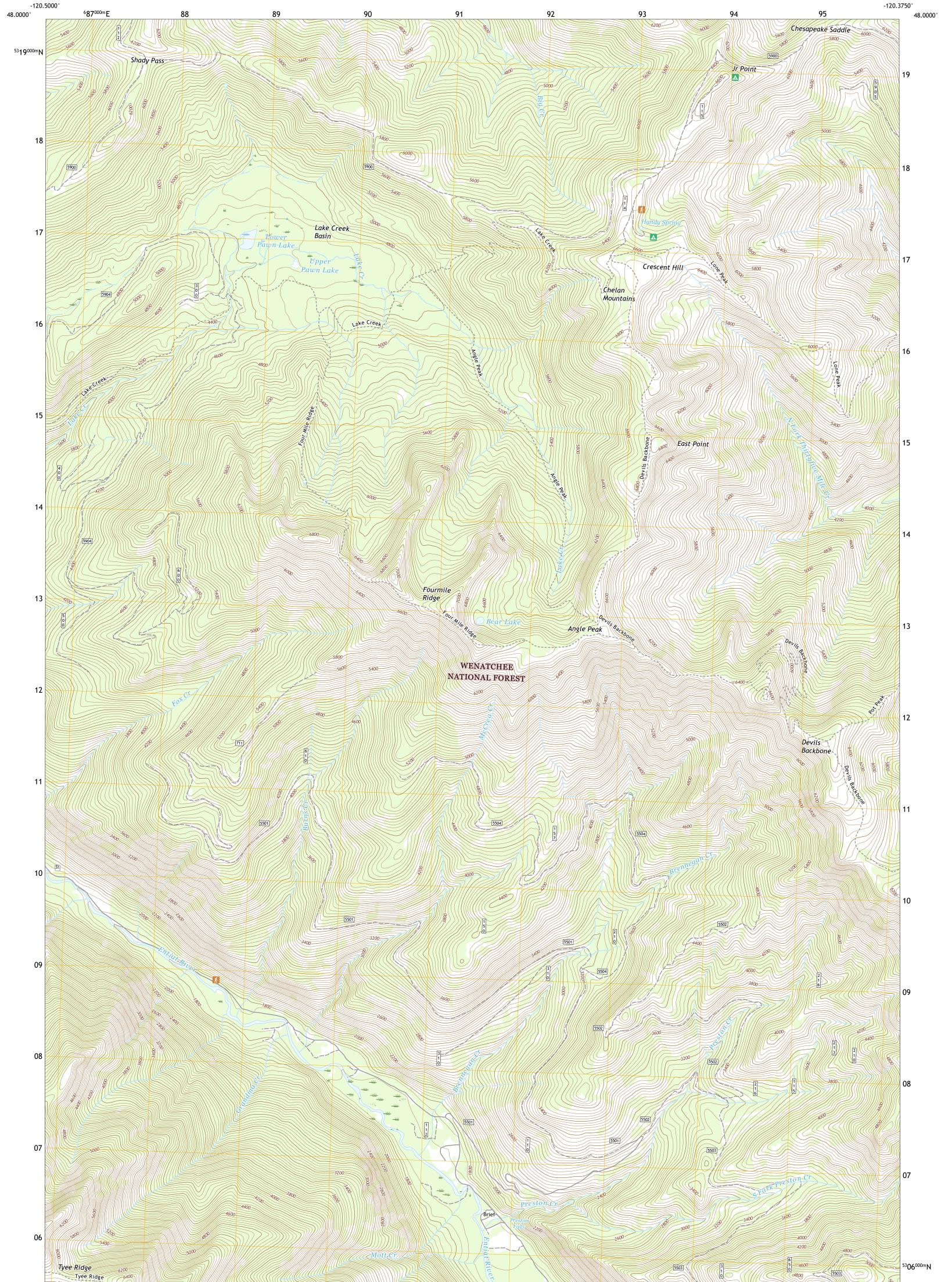


The National Map US Topo

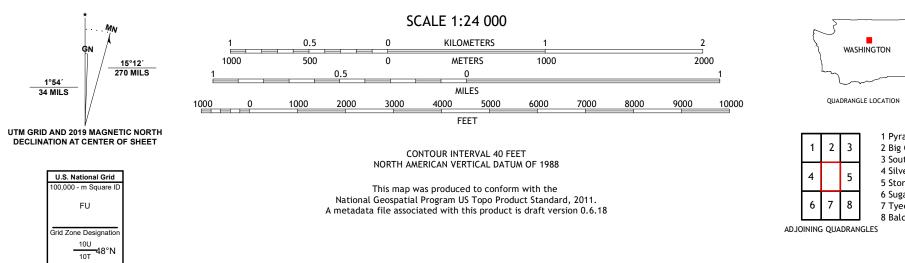
TOPLIST STATUE

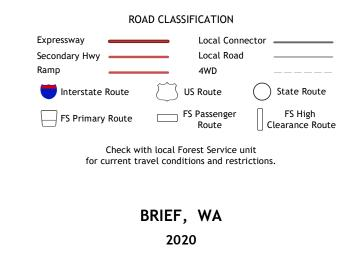
BRIEF QUADRANGLE WASHINGTON - CHELAN COUNTY 7.5-MINUTE SERIES





Produced by the United States Geological Survey North American Datum of 1983 (NAD83) World Geodetic System of 1984 (WGS84). Projection and 1 000-meter grid:Universal Transverse Mercator, Zone 10T This map is not a legal document. Boundaries may be generalized for this map scale. Private lands within government reservations may not be shown. Obtain permission before entering private lands.





1 Pyramid Mountain

2 Big Goat Mountain

3 South Navarre Peak 4 Silver Falls

5 Stormy Mountain

6 Sugarloaf Peak 7 Tyee Mountain 8 Baldy Mountain

