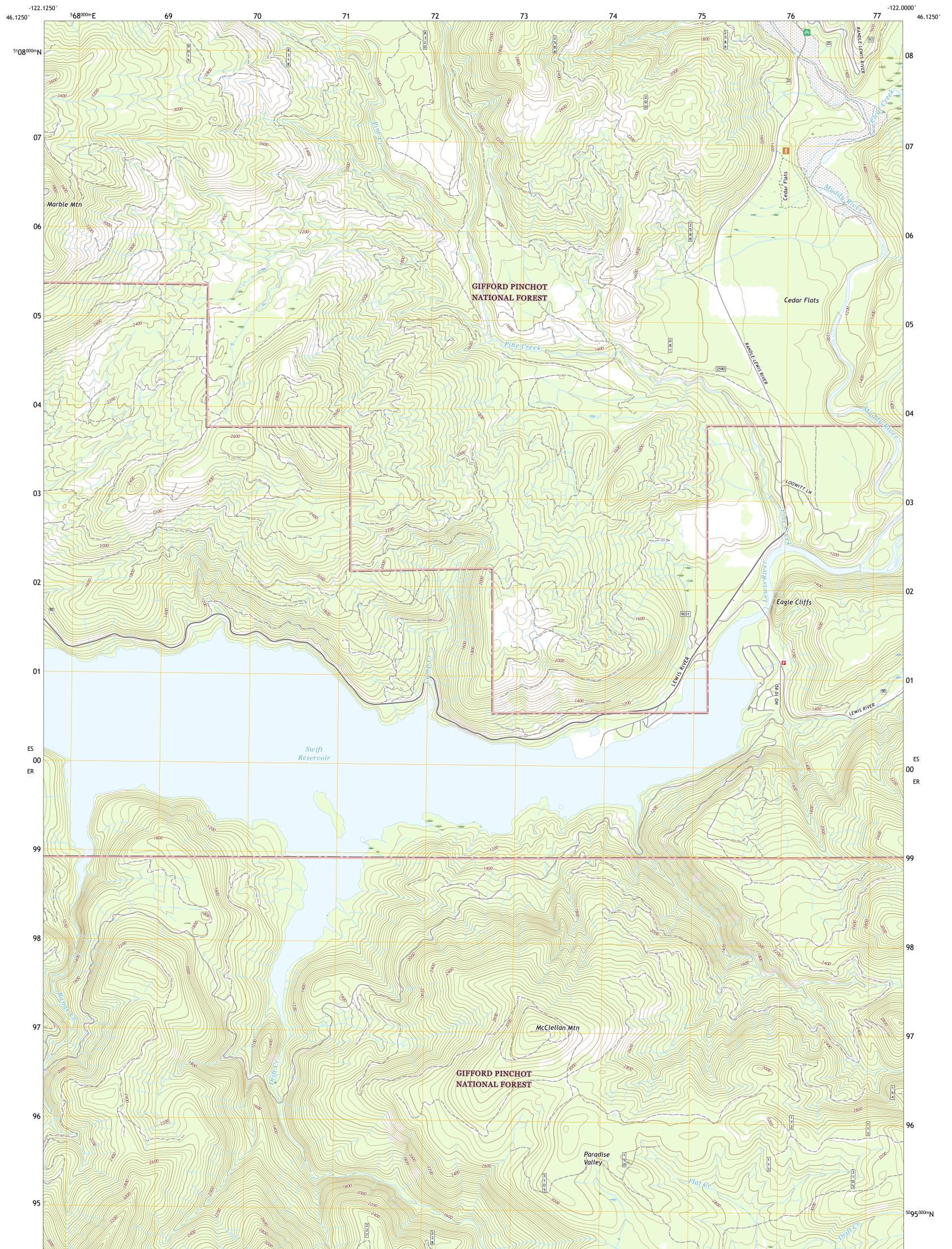




TOREST SERVICE


CEDAR FLATS QUADRANGLE WASHINGTON - SKAMANIA COUNTY 7.5-MINUTE SERIES

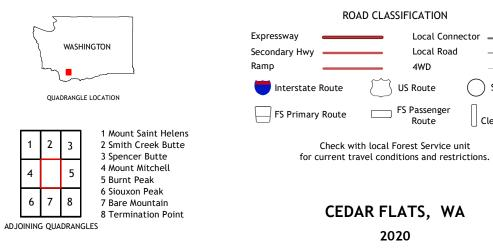


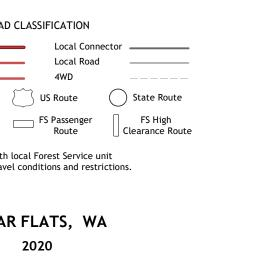


Produced by the United States Geological Survey North American Datum of 1983 (NAD83) World Geodetic System of 1984 (WGS84). Projection and 1 000-meter grid: Universal Transverse Mercator, Zone 10T This map is not a legal document. Boundaries may be generalized for this map scale. Private lands within government reservations may not be shown. Obtain permission before entering private lands.

Census Bureau, 2016 FSTopo Data ted Forest Service updates, 2013 GNIS, 1979 - 1992
ed Forest Service updates, 2013 GNIS, 1979 - 1992
GNIS, 1979 - 1992
drography Dataset, 1899 - 2019
al Elevation Dataset, 2001 - 2017
metadata file 2017 - 2018
BLM, 2019
s Inventory 1975 - 1984







NSN. 7643016401630 NGA REF NO. USGSX24K7799