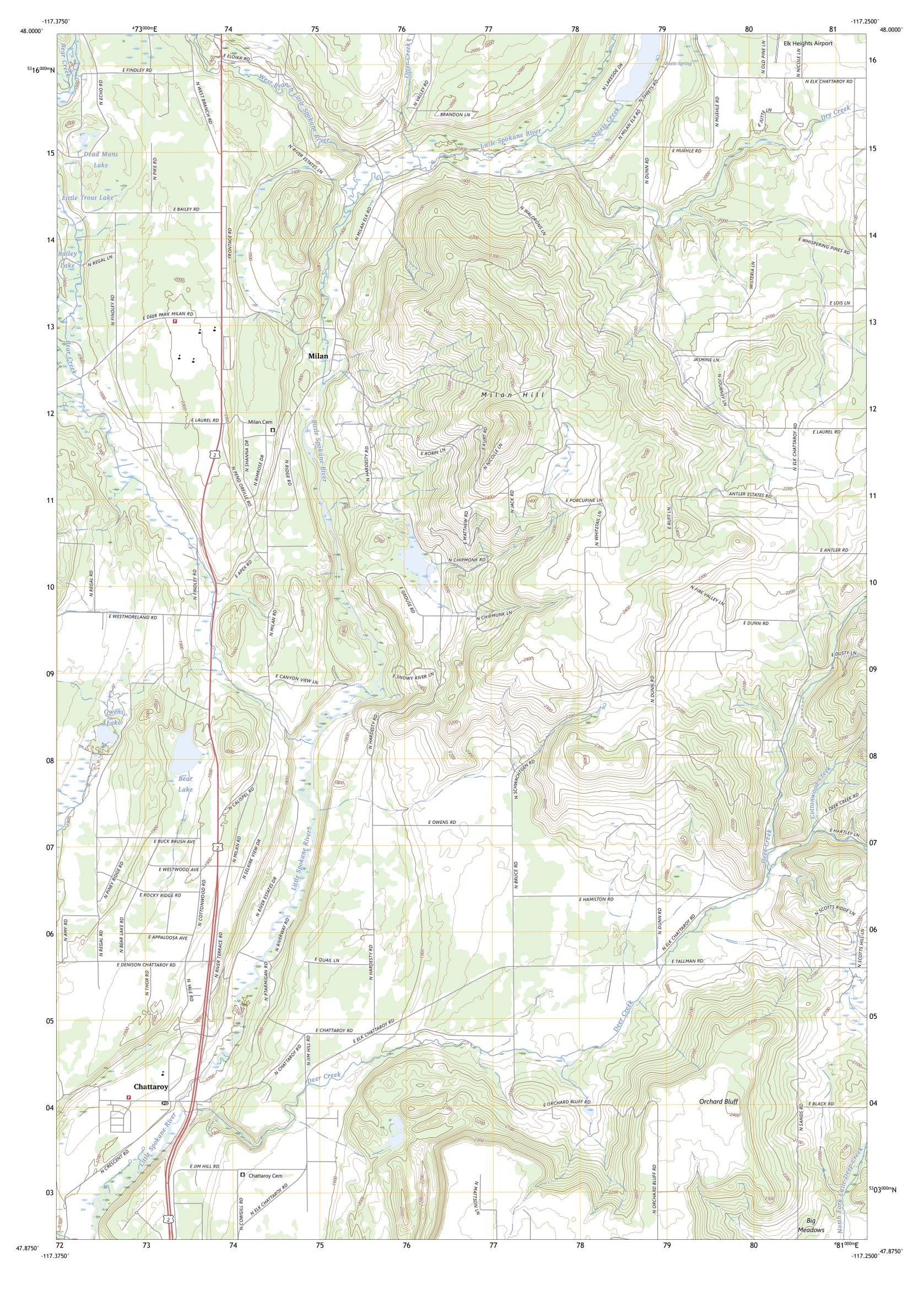


7.5-MINUTE SERIES

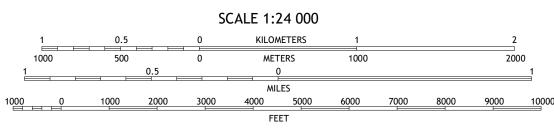






Grid Zone Designati

11U 11T 48°N



CONTOUR INTERVAL 20 FEET NORTH AMERICAN VERTICAL DATUM OF 1988

This map was produced to conform with the National Geospatial Program US Topo Product Standard.



ADJOINING QUADRANGLES

4 Deer Park 5 Mount Kit Carson

6 Dartford 7 Mead

8 Foothills



