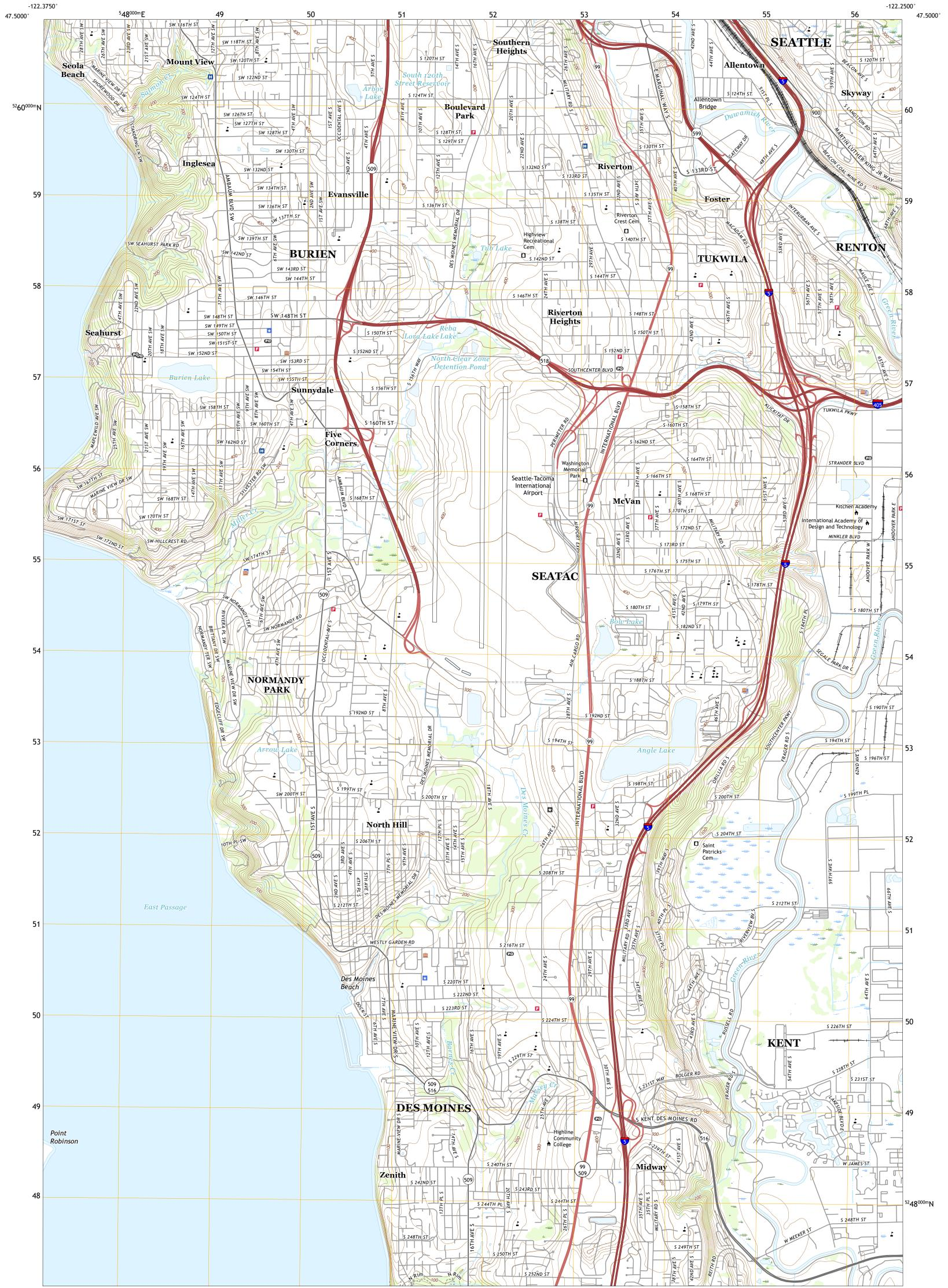
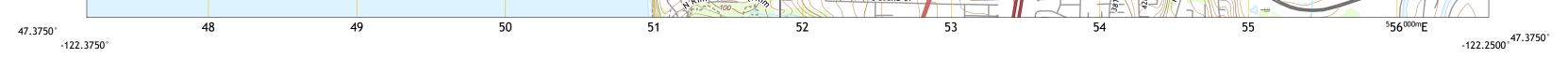
Science for a changing world U.S. DEPARTMENT OF THE INTERIOR

U.S. GEOLOGICAL SURVEY

The National Map US Topo


DES MOINES QUADRANGLE WASHINGTON - KING COUNTY 7.5-MINUTE SERIES





Produced by the United States Geological Survey North American Datum of 1983 (NAD83) World Geodetic System of 1984 (WGS84). Projection and 1 000-meter grid: Universal Transverse Mercator, Zone 10T This map is not a legal document. Boundaries may be generalized for this map scale. Private lands within government reservations may not be shown. Obtain permission before entering private lands.

Imagery.... Roads..... ...NAIP, August 2015 - November 2015 U.S. Census Bureau, 2016GNIS, 1979 - 2019 Names.... Hydrography..... Contours...... Boundaries.....



NSN. 7643016401744