
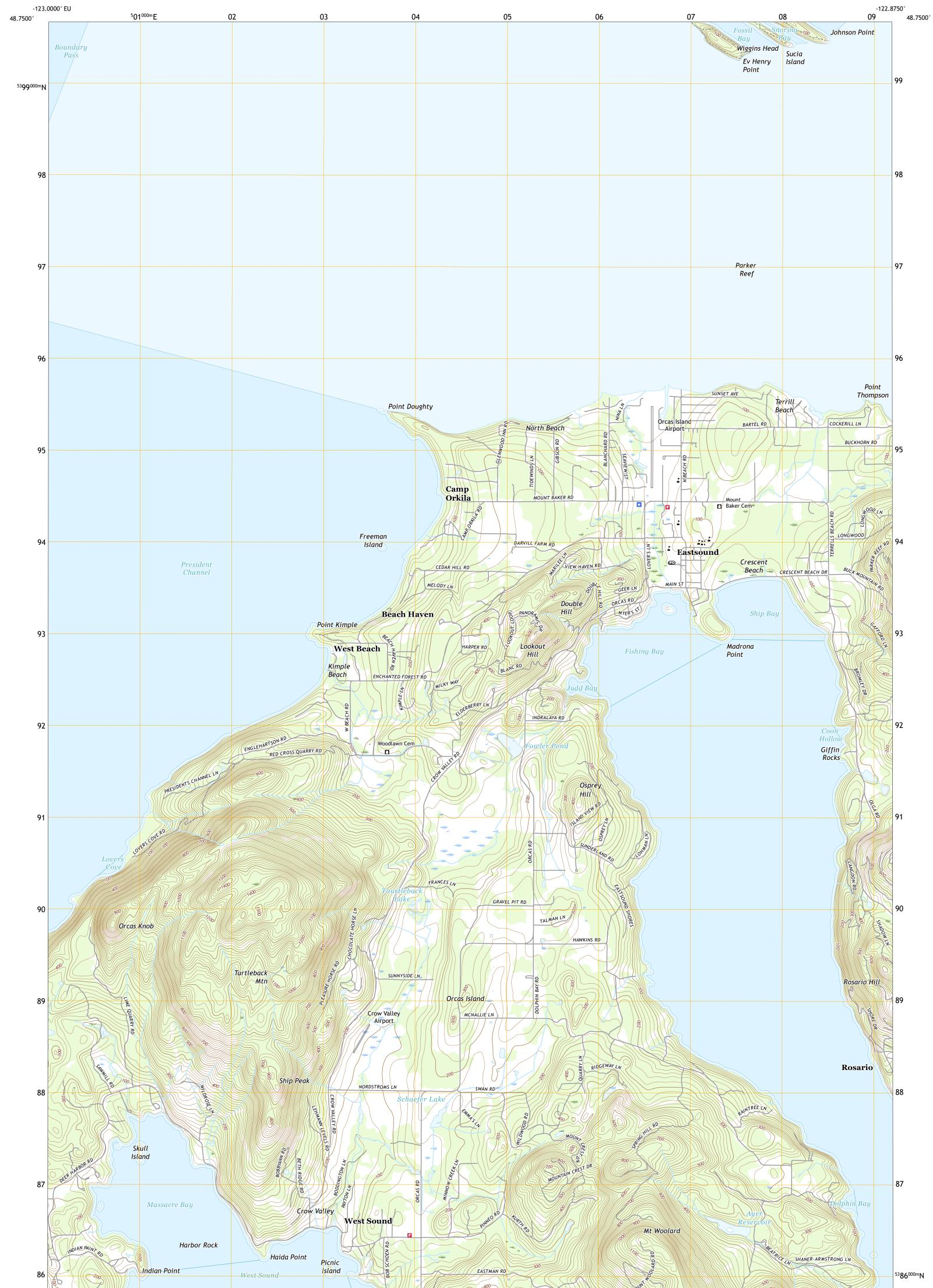


U.S. GEOLOGICAL SURVEY







Produced by the United States Geological Survey North American Datum of 1983 (NAD83) World Geodetic System of 1984 (WGS84). Projection and 1 000-meter grid:Universal Transverse Mercator, Zone 10U This map is not a legal document. Boundaries may be generalized for this map scale. Private lands within government reservations may not be shown. Obtain permission before entering private lands.

 Imagery......NAIP, August 2015 - November 2015

 Roads......NAIP, August 2015 - November 2015

 Roads......Naioal U.S.
 Census Bureau, 2016

 Names......GNIS, 1979 - 2019

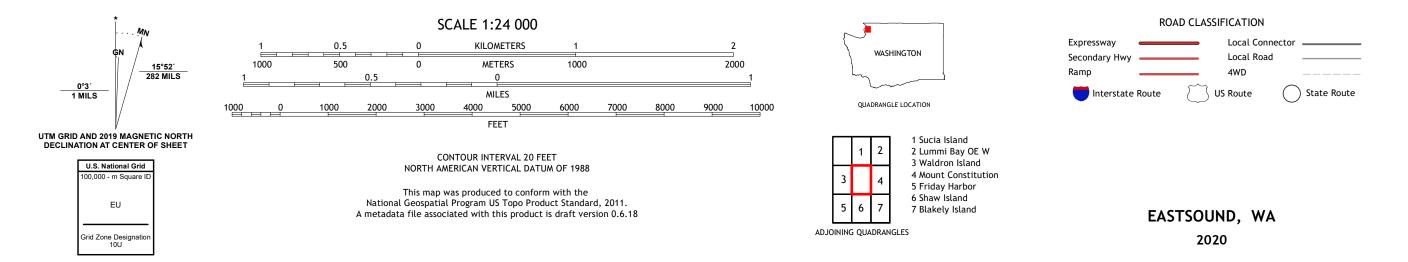
 Hydrography......National Hydrography Dataset, 1899 - 2019

 Contours.....National Elevation Dataset, 1999 - 2000

 Boundaries.....Multiple sources; see metadata file 2018

 Public Land Survey System.......BLM, 2019

 Wetlands.......FWS National Wetlands Inventory 1973 - 1980



NSN. 7643016401781 NGA REF NO. USGSX24K13535