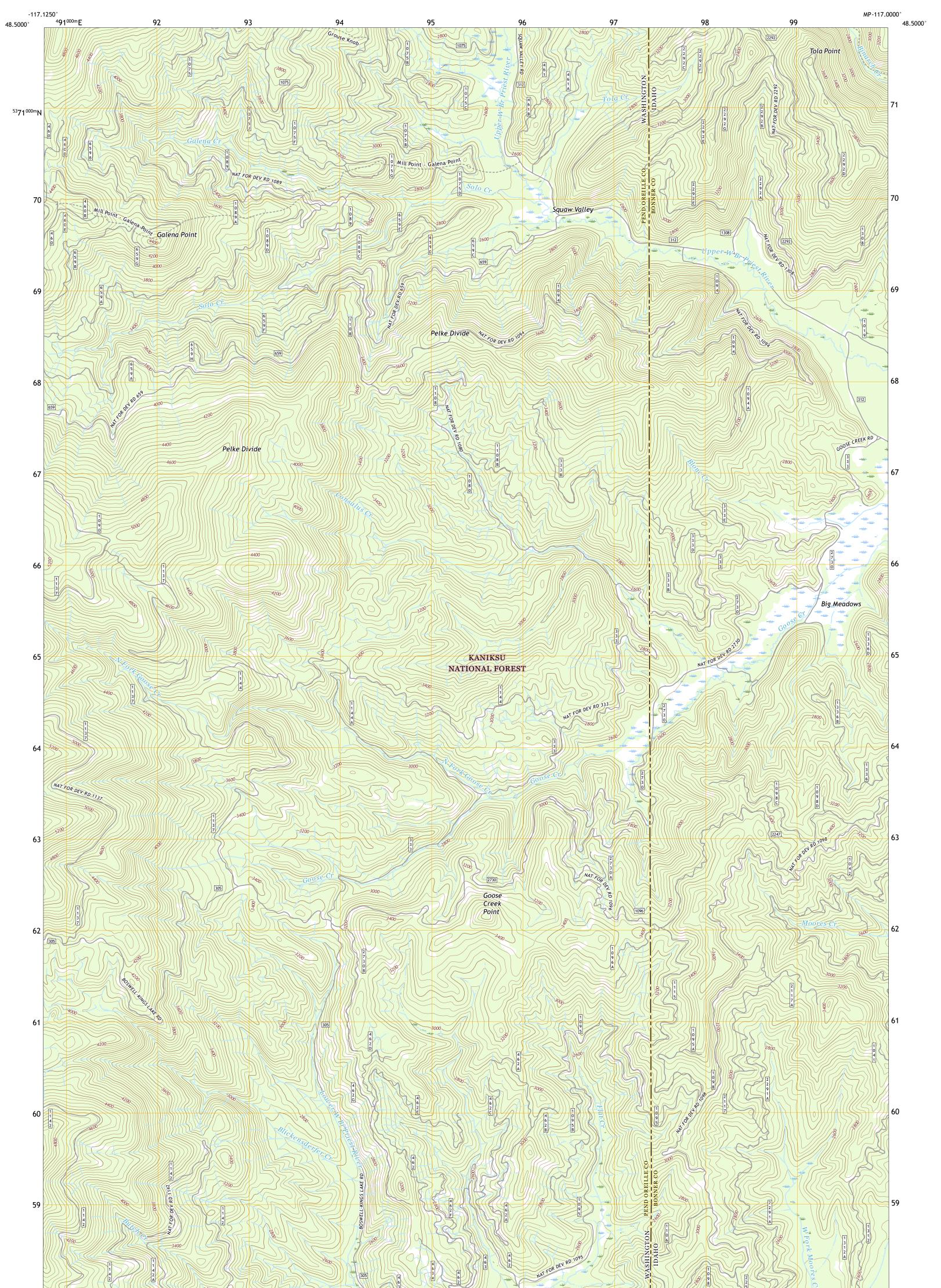


The National Map US Topo

ULST SERVICE


GALENA POINT QUADRANGLE WASHINGTON - IDAHO 7.5-MINUTE SERIES

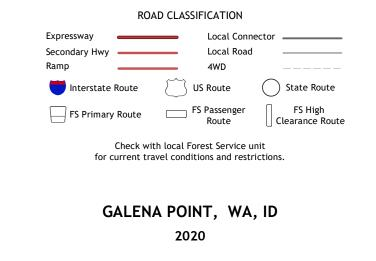




Produced by the United States Geological Survey North American Datum of 1983 (NAD83) World Geodetic System of 1984 (WGS84). Projection and 1 000-meter grid:Universal Transverse Mercator, Zone 11U This map is not a legal document. Boundaries may be generalized for this map scale. Private lands within government reservations may not be shown. Obtain permission before entering private lands.

ImageryNAIP, September 2015 - January 2018	
Roads U.S. Census Bureau, Not Available	UT
Roads within US Forest Service LandsFSTopo Data	D
with limited Forest Service updates, 2013	
NamesGNIS, 1979 - 2018	
HydrographyDational Hydrography Dataset, 2002 - 2019	
ContoursDational Elevation Dataset, 1999	
BoundariesMultiple sources; see metadata file 2017 - 2018	
Public Land Survey SystemBLM, 2014 - 2019	
WetlandsFWS National Wetlands Inventory 1981 - 1983	





1 North Baldy 2 Gleason Mountain

3 Priest Lake SW 4 Browns Lake

5 Outlet Bay 6 Skookum Creek

8 Quartz Mountain

7 Bead Lake

## NSN. 7 6 4 3 0 1 6 4 0 1 8 7 8 NGA REF NO. US GSX24 K 1 6 6 7 3