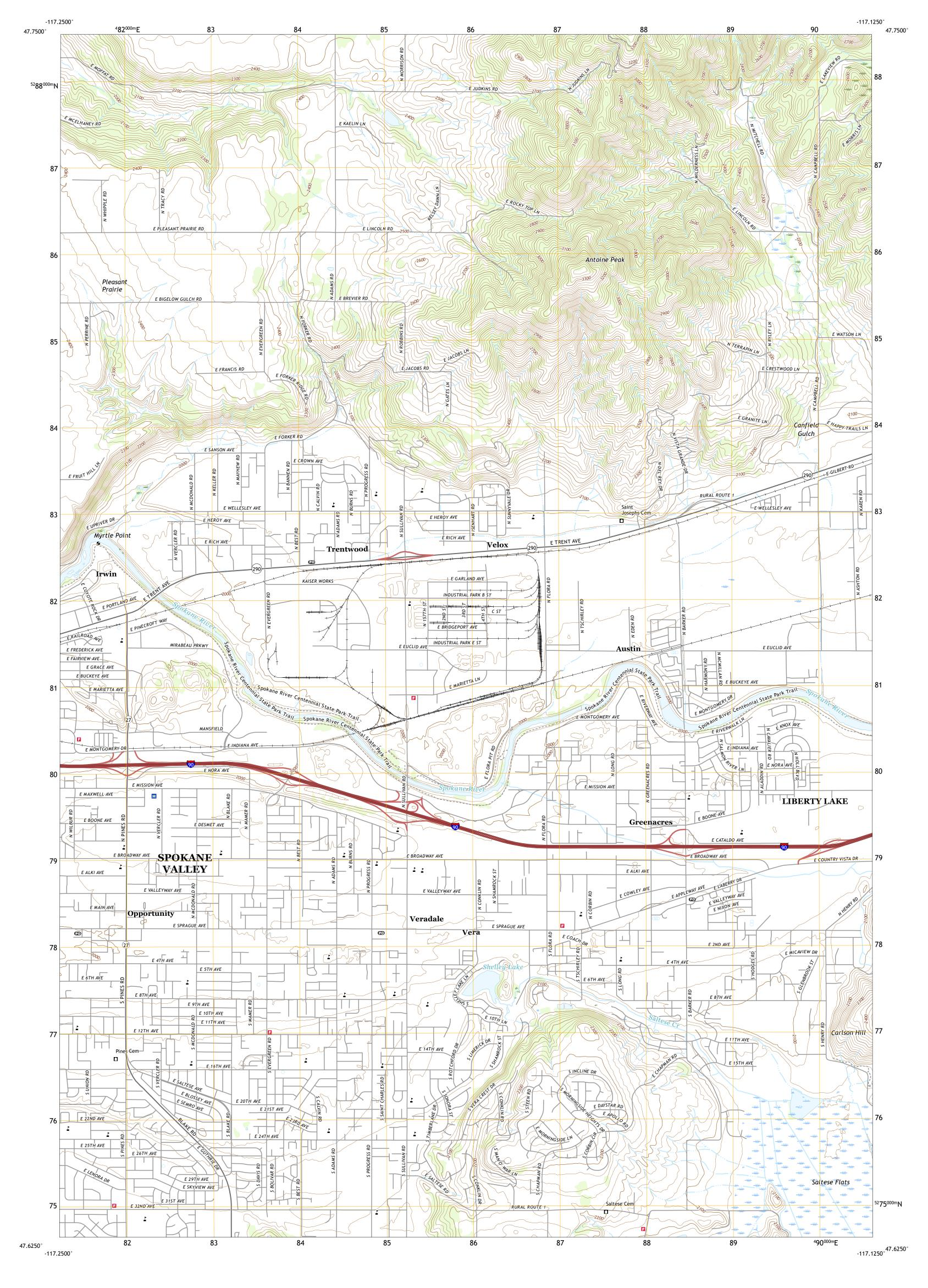
7.5-MINUTE SERIES



Produced by the United States Geological Survey North American Datum of 1983 (NAD83) World Geodetic System of 1984 (WGS84). Projection and 1 000-meter grid:Universal Transverse Mercator, Zone 11T This map is not a legal document. Boundaries may be generalized for this map scale. Private lands within government reservations may not be shown. Obtain permission before entering private lands. Imagery... Roads..... ...NAIP, July 2015 - January 2016 U.S. Census Bureau, 2016 ......GNIS, 1979 - 2019 Names.... Hydrography..... Contours...... Boundaries.....


National

Wetlands

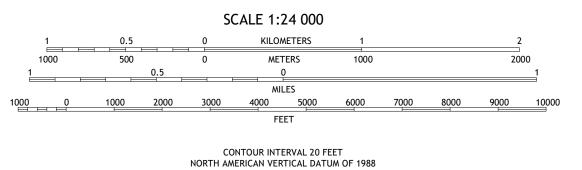
.....BLM, 2019

Public Land Survey System.....
Wetlands......FWS Natio

Wetlands.....



Grid Zone Designati 11T



This map was produced to conform with the National Geospatial Program US Topo Product Standard, 2011.

A metadata file associated with this product is draft version 0.6.18



ADJOINING QUADRANGLES

4 Spokane NE

5 Liberty Lake

6 Spokane SE 7 Freeman

8 Mica Peak



