


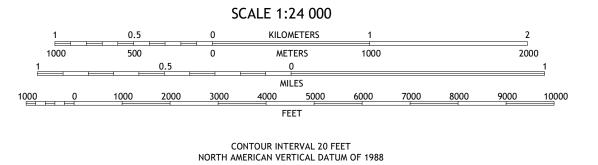
Produced by the United States Geological Survey



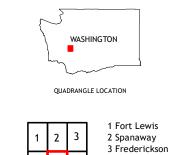
ET

ES

Grid Zone Designati 10T



This map was produced to conform with the National Geospatial Program US Topo Product Standard, 2011. A metadata file associated with this product is draft version 0.6.18



ADJOINING QUADRANGLES

4 McKenna 5 Tanwax Lake

8 Eatonville

6 Lake Lawrence 7 Bald Hill



