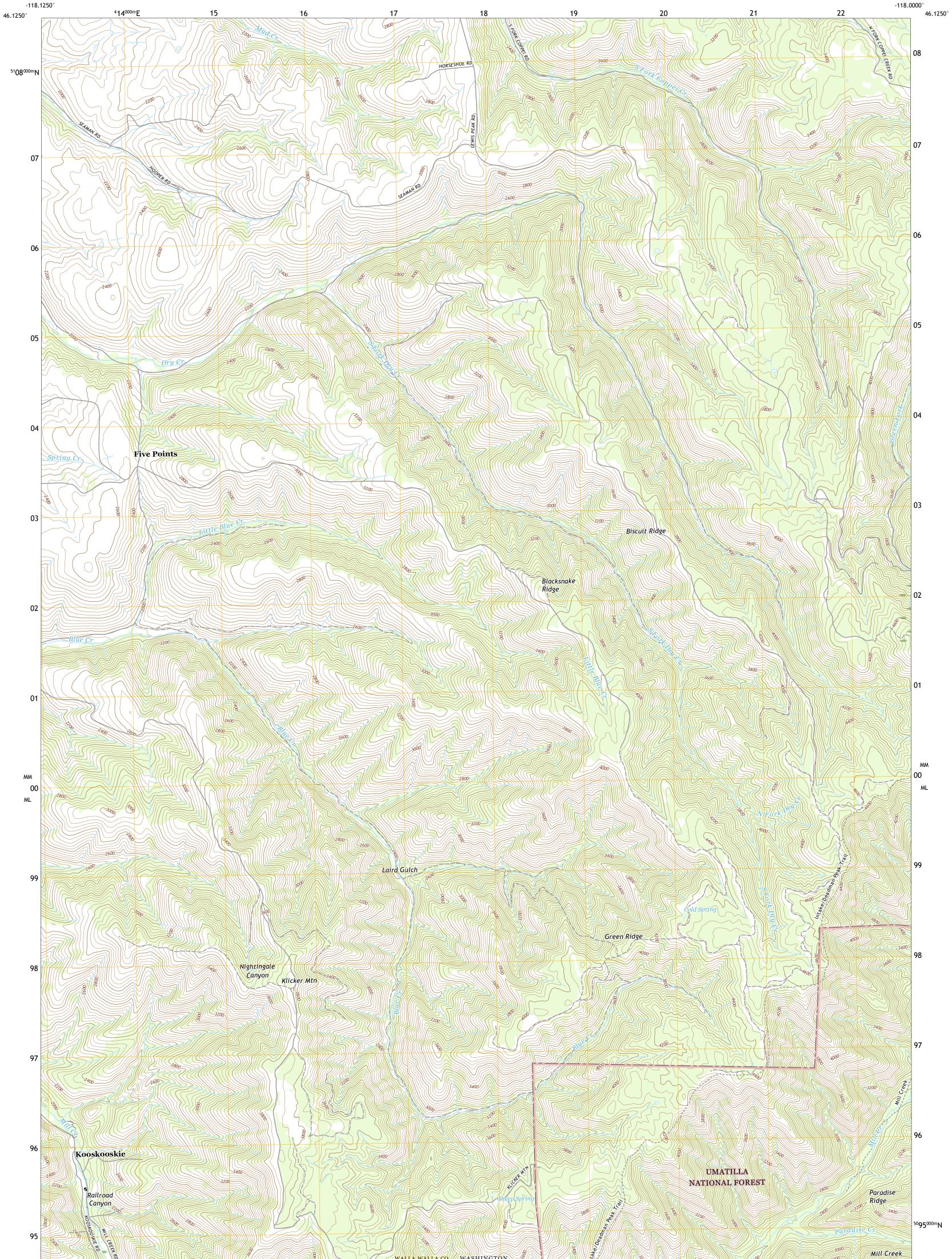




USS STREET


KOOSKOOSKIE QUADRANGLE WASHINGTON - OREGON 7.5-MINUTE SERIES

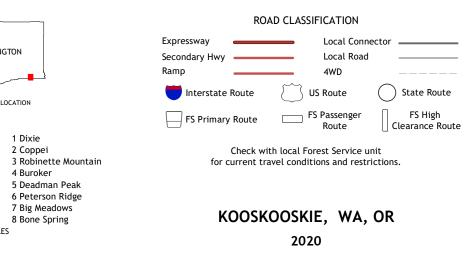




Produced by the United States Geological Survey North American Datum of 1983 (NAD83) World Geodetic System of 1984 (WGS84). Projection and 1 000-meter grid:Universal Transverse Mercator, Zone 11T This map is not a legal document. Boundaries may be generalized for this map scale. Private lands within government reservations may not be shown. Obtain permission before entering private lands.

Imagery	NAIP, June 2015 - September 2016
Roads	U.S. Census Bureau, 2016
Roads within US Forest Servic	e Lands FSTopo Data
	with limited Forest Service updates, 2013
Names	GNIS, 1979 - 2015
HydrographyNat	tional Hydrography Dataset, 2006 - 2012
Contours	National Elevation Dataset, 2019
BoundariesMultiple sources	; see metadata file 2017 - 2018
Public Land Survey System	BLM, 2019
WetlandsFWS National	Wetlands Inventory 1981 - 1982





1 Dixie

5

8

4 Buroker

8 Bone Spring

