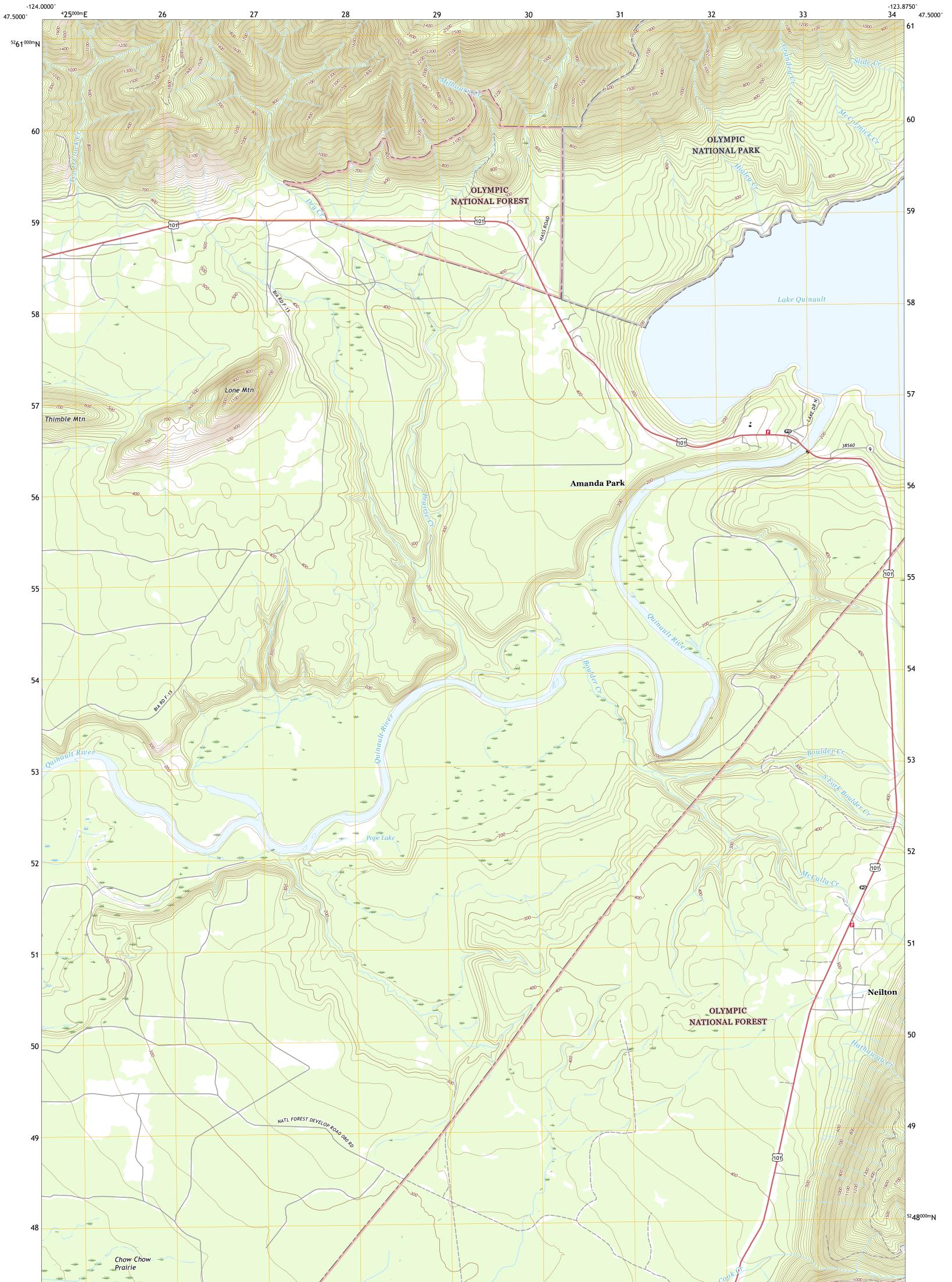





COLEST SERVICE

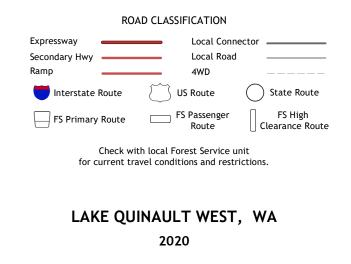
LAKE QUINAULT WEST QUADRANGLE WASHINGTON - GRAYS HARBOR COUNTY 7.5-MINUTE SERIES





Produced by the United States Geological Survey North American Datum of 1983 (NAD83) World Geodetic System of 1984 (WGS84). Projection and 1 000-meter grid:Universal Transverse Mercator, Zone 10T This map is not a legal document. Boundaries may be generalized for this map scale. Private lands within government reservations may not be shown. Obtain permission before entering private lands.





## NSN. 7643016402064 NGA REF NO. USGSX24K24629