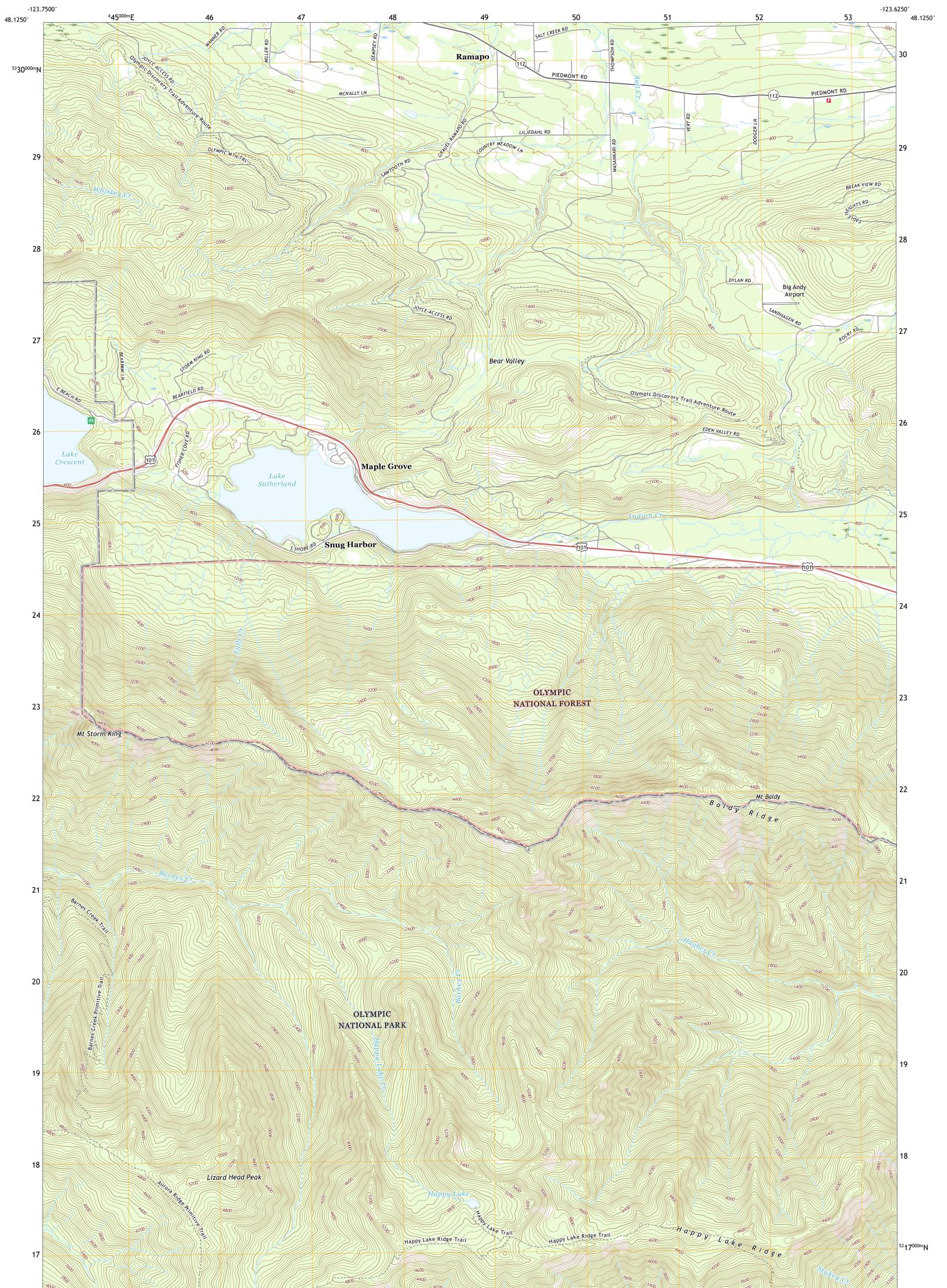







LAKE SUTHERLAND QUADRANGLE WASHINGTON - CLALLAM COUNTY 7.5-MINUTE SERIES

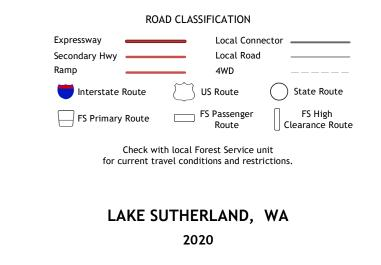




Produced by the United States Geological Survey North American Datum of 1983 (NAD83) World Geodetic System of 1984 (WGS84). Projection and 1 000-meter grid:Universal Transverse Mercator, Zone 10U\10T This map is not a legal document. Boundaries may be generalized for this map scale. Private lands within government reservations may not be shown. Obtain permission before entering private lands.

Imagery	NAIP, August 2015 - November 20	015
Roads	U.S. Census Bureau, 20	016
Roads within US Forest Service	LandsFSTopo D	)ata
Ŵ	vith limited Forest Service updates, 20	013
Names	GNIS, 1979 - 20	017
HydrographyNatic	onal Hydrography Dataset, 2003 - 20	019
Contours	National Elevation Dataset, 1999 - 20	020
BoundariesMultiple sources;	see metadata file 2017 - 20	018
Public Land Survey System	BLM, 20	019
Wetlands	Wetlands Inventory 19	981





WASHINGTON

5

1 Disque

2 Joyce

3 Angeles Point 4 Lake Crescent

5 Elwha 6 Bogachiel Peak

7 Mount Carrie

8 Hurricane Hill

## NSN. 7 6 4 3 0 1 6 4 0 2 0 6 9 NGA REF NO. US GS X 2 4 K 2 4 6 6 4