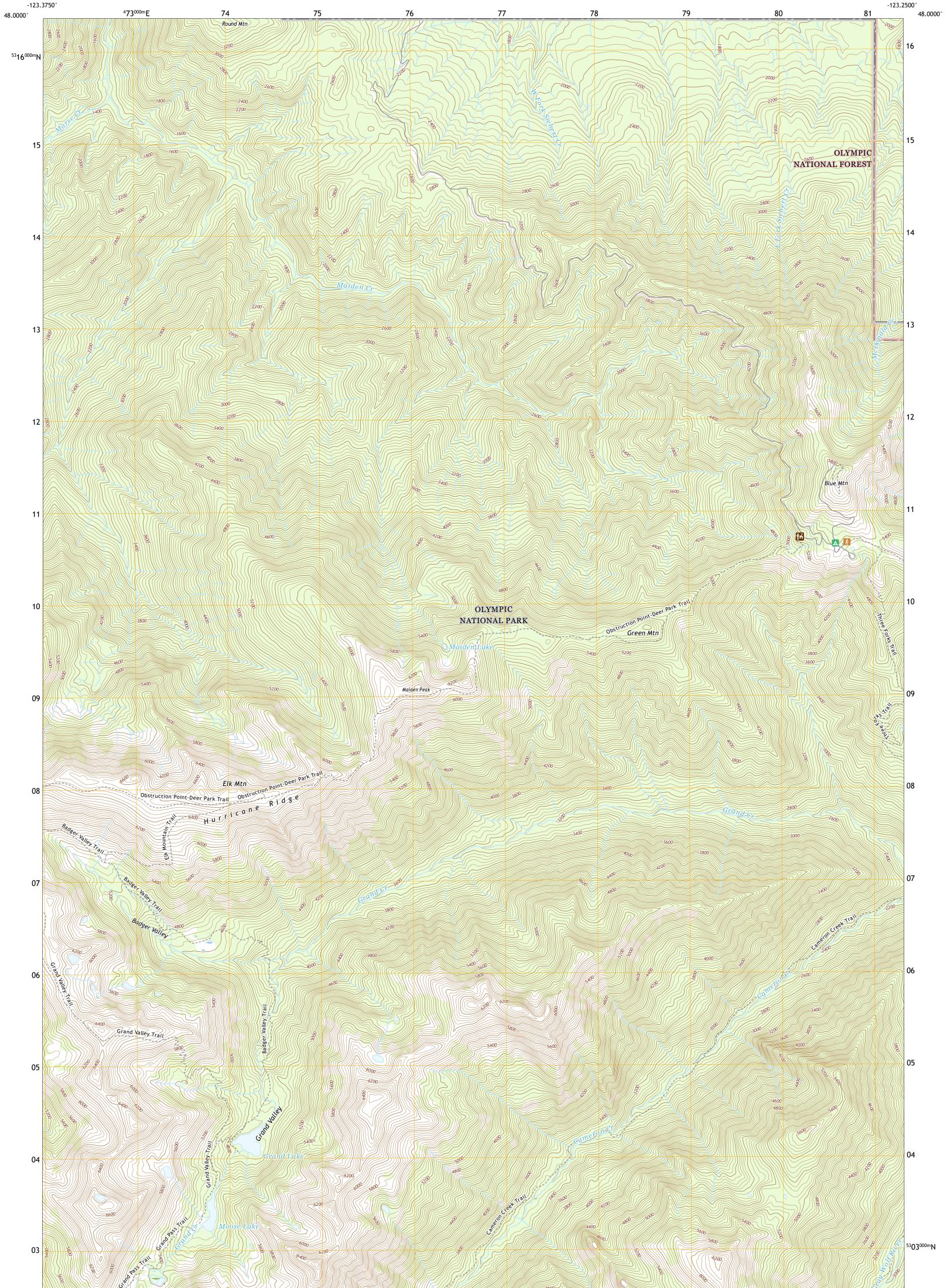


MAIDEN PEAK QUADRANGLE WASHINGTON - CLALLAM COUNTY 7.5-MINUTE SERIES


USS STREET

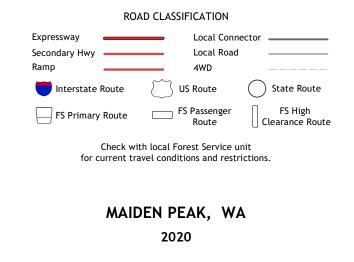




Produced by the United States Geological Survey North American Datum of 1983 (NAD83) World Geodetic System of 1984 (WGS84). Projection and 1 000-meter grid:Universal Transverse Mercator, Zone 10T This map is not a legal document. Boundaries may be generalized for this map scale. Private lands within government reservations may not be shown. Obtain permission before entering private lands.

Imagery	NAIP, July 2015 - November 2015
Roads	
Roads within US Forest	Service LandsFSTopo Data
	with limited Forest Service updates, Not Available
Names	GNIS, 1979 - 2017
Hydrography	National Hydrography Dataset, 2003 - 2019
Contours	National Elevation Dataset, 1999 - 2020
BoundariesMultiple	sources; see metadata file 2017 - 2018
Public Land Survey Syste	emBLM, 2019
WetlandsFWS	National Wetlands Inventory 1981





1 Port Angeles 2 Morse Creek

5 Tyler Peak

3 Carlsborg 4 Mount Angeles

6 McCartney Peak 7 Wellesley Peak

8 Mount Deception

NSN. 7643016402154 NGA REF NO. USGSX24K72445