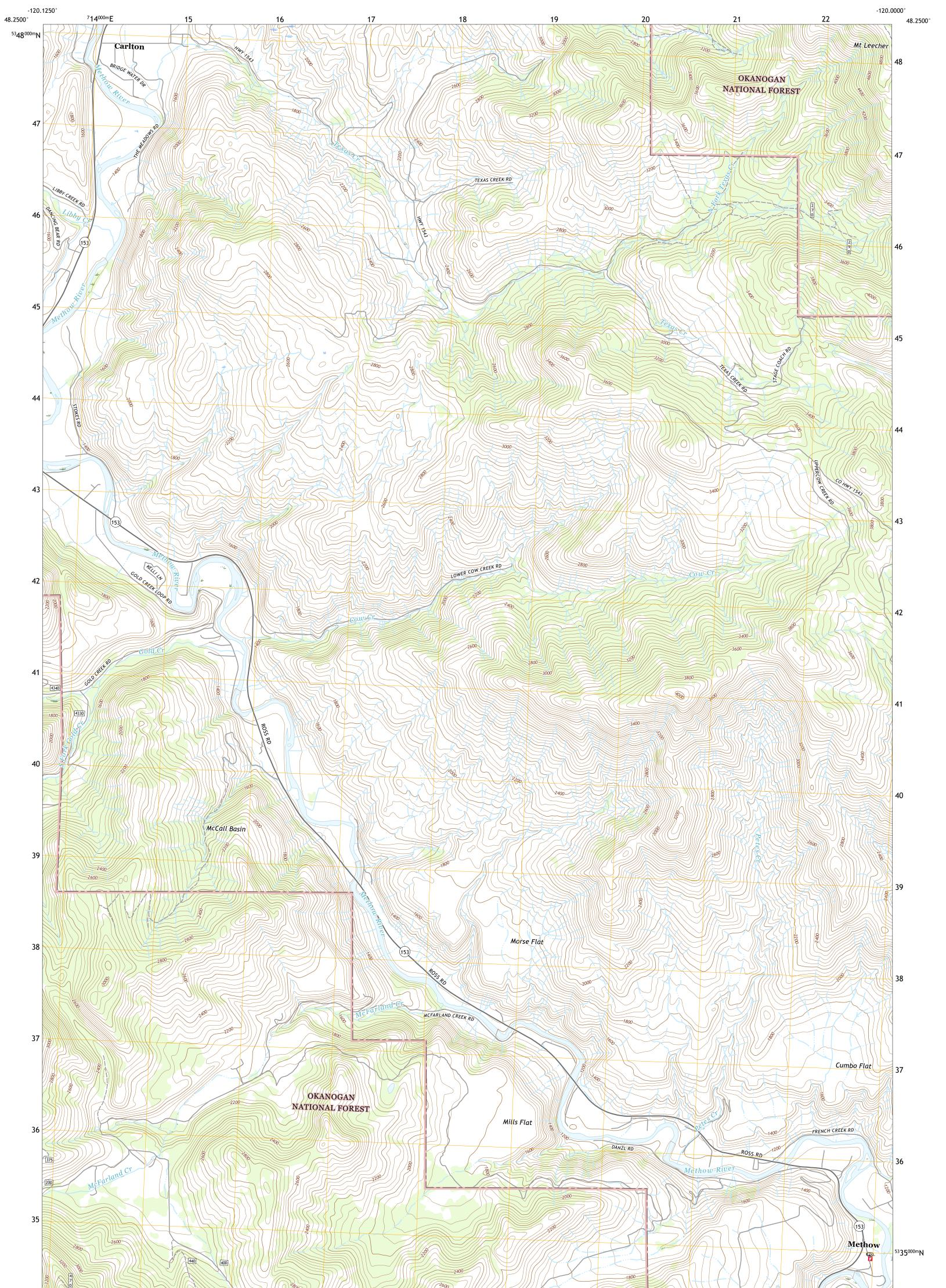


The National Map US Topo

ULST SPACE


METHOW QUADRANGLE WASHINGTON - OKANOGAN COUNTY 7.5-MINUTE SERIES

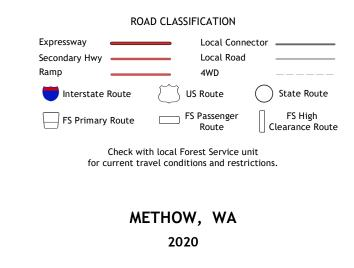




Produced by the United States Geological Survey North American Datum of 1983 (NAD83) World Geodetic System of 1984 (WGS84). Projection and 1 000-meter grid:Universal Transverse Mercator, Zone 10U\11U This map is not a legal document. Boundaries may be generalized for this map scale. Private lands within government reservations may not be shown. Obtain permission before entering private lands.

Imagery......NAIP, August 2015 - January 2016 Roads......U.S. Census Bureau, 2016 Roads within US Forest Service Lands.......FSTopo Data with limited Forest Service updates, 2013 Names......GNIS, 1979 - 2019 Hydrography......GNIS, 1979 - 2019 Hydrography.....National Hydrography Dataset, 2005 - 2019 Contours.....Nultiple sources; see metadata file 2017 - 2018 Public Land Survey System......BLM, 2019 Wetlands......BLM, 2019





1 Twisp West

2 Twisp East

6 Oss Peak

8 Pateros

3 Thrapp Mountain 4 Hungry Mountain 5 Knowlton Knob

7 Cooper Mountain

