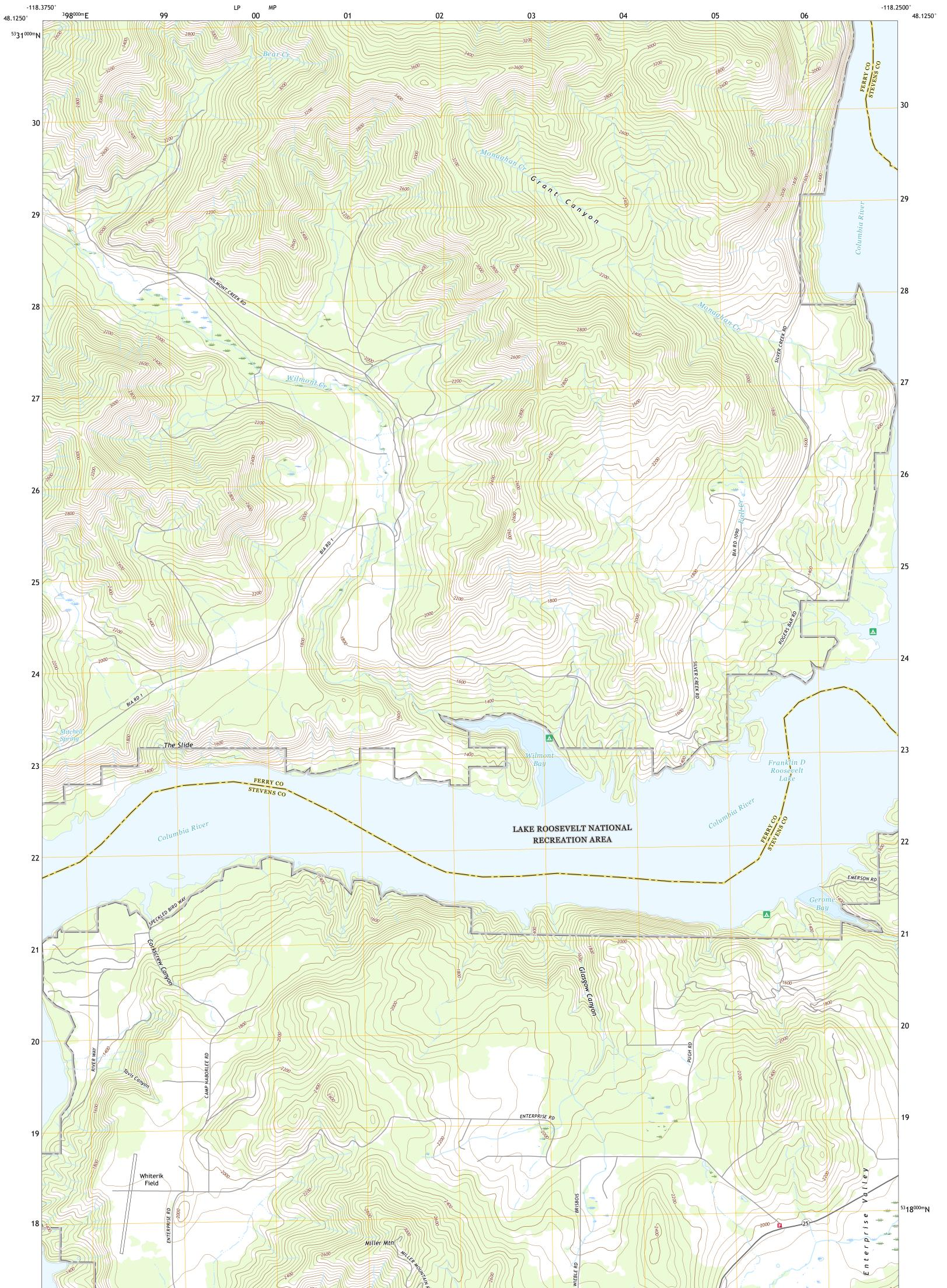





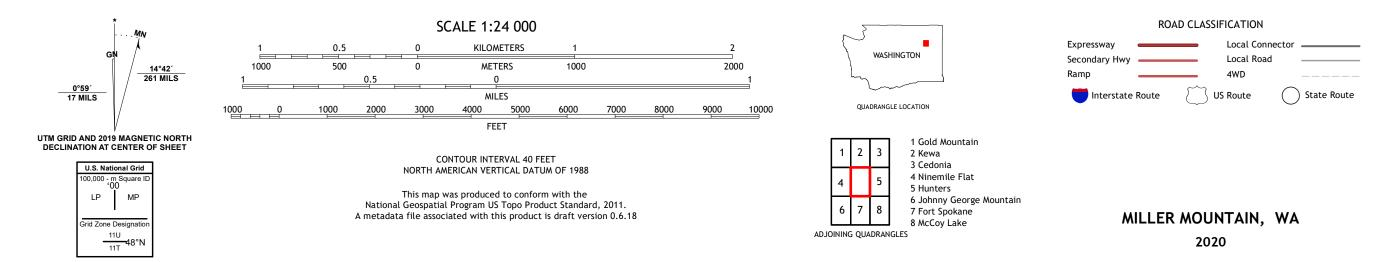
MILLER MOUNTAIN QUADRANGLE WASHINGTON 7.5-MINUTE SERIES





Produced by the United States Geological Survey North American Datum of 1983 (NAD83) World Geodetic System of 1984 (WGS84). Projection and 1 000-meter grid:Universal Transverse Mercator, Zone 11U\11T This map is not a legal document. Boundaries may be generalized for this map scale. Private lands within government reservations may not be shown. Obtain permission before entering private lands.

Imagery......NAIP, August 2015 - January 2016 Roads......ORIS, 1979 - 2019 Hydrography......GNIS, 1979 - 2019 Contours.....National Hydrography Dataset, 2005 - 2019 Contours.....National Elevation Dataset, 2001 Boundaries.....Multiple sources; see metadata file 2017 - 2018 Public Land Survey System......BLM, 2019 Wetlands......BLM, 2019



NSN. 76430164022111 NGA REF NO. USGSX24K29333