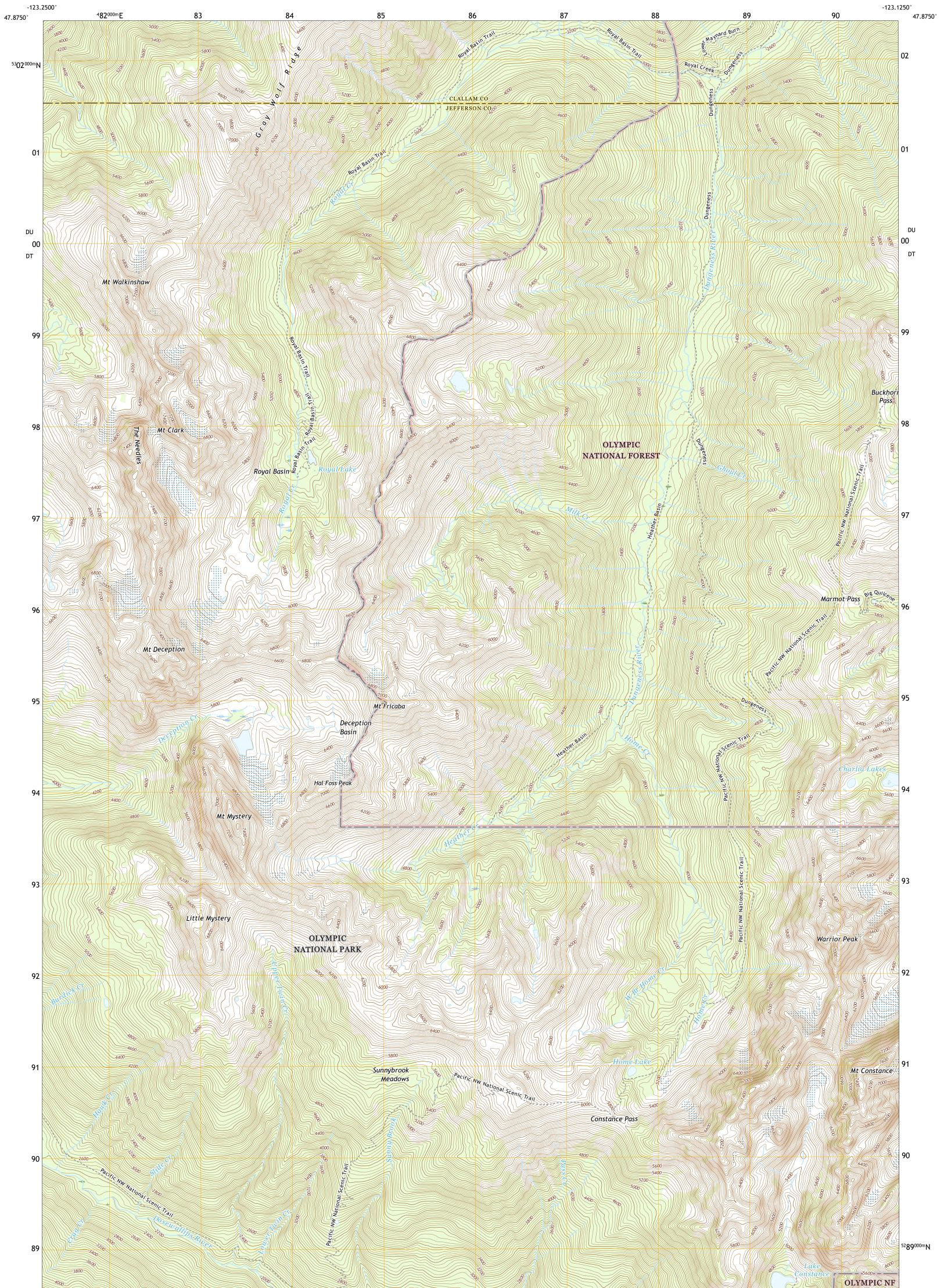
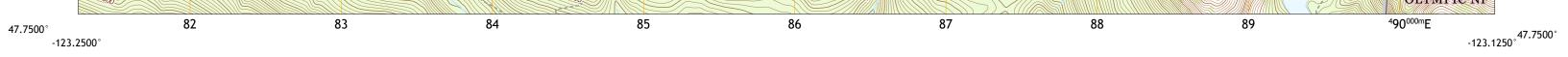


The National Map US Topo

ULST SPACE

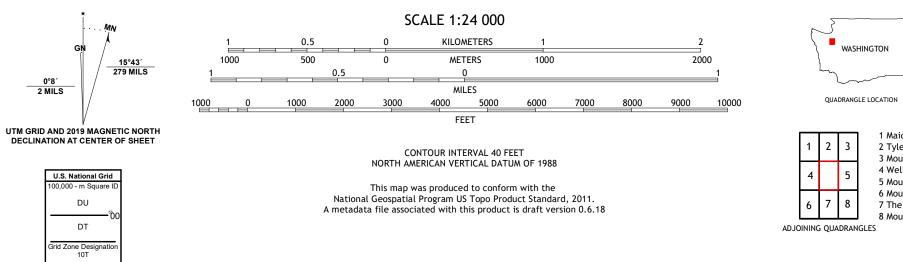
MOUNT DECEPTION QUADRANGLE WASHINGTON 7.5-MINUTE SERIES

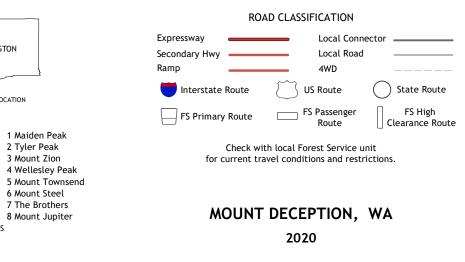




Produced by the United States Geological Survey North American Datum of 1983 (NAD83) World Geodetic System of 1984 (WGS84). Projection and 1 000-meter grid:Universal Transverse Mercator, Zone 10T This map is not a legal document. Boundaries may be generalized for this map scale. Private lands within government reservations may not be shown. Obtain permission before entering private lands.

magery				
Roads	U.S.	Census	Bureau, Not	Available
Roads within US Forest	Service La	nds	FST	opo Data
	with limited F	Forest Serv	ice updates, No	ot Available
Names			GNIS,	1979 - 2017
Hydrography	National	Hydrograph	ny Dataset, 20	03 - 2019
Contours	Nat	ional Ele	evation Datas	et, 2020
BoundariesMultiple	sources;	see r	netadata fi	le 2019
Public Land Survey Syste	m		В	LM, 2019
WetlandsFWS	National	Wetlands	Inventory	1981





1 Maiden Peak

4 Wellesley Peak

6 Mount Steel

7 The Brothers

8 Mount Jupiter

2 Tyler Peak 3 Mount Zion

5

NSN. 7643016402252 NGA REF NO. USGSX24K30558