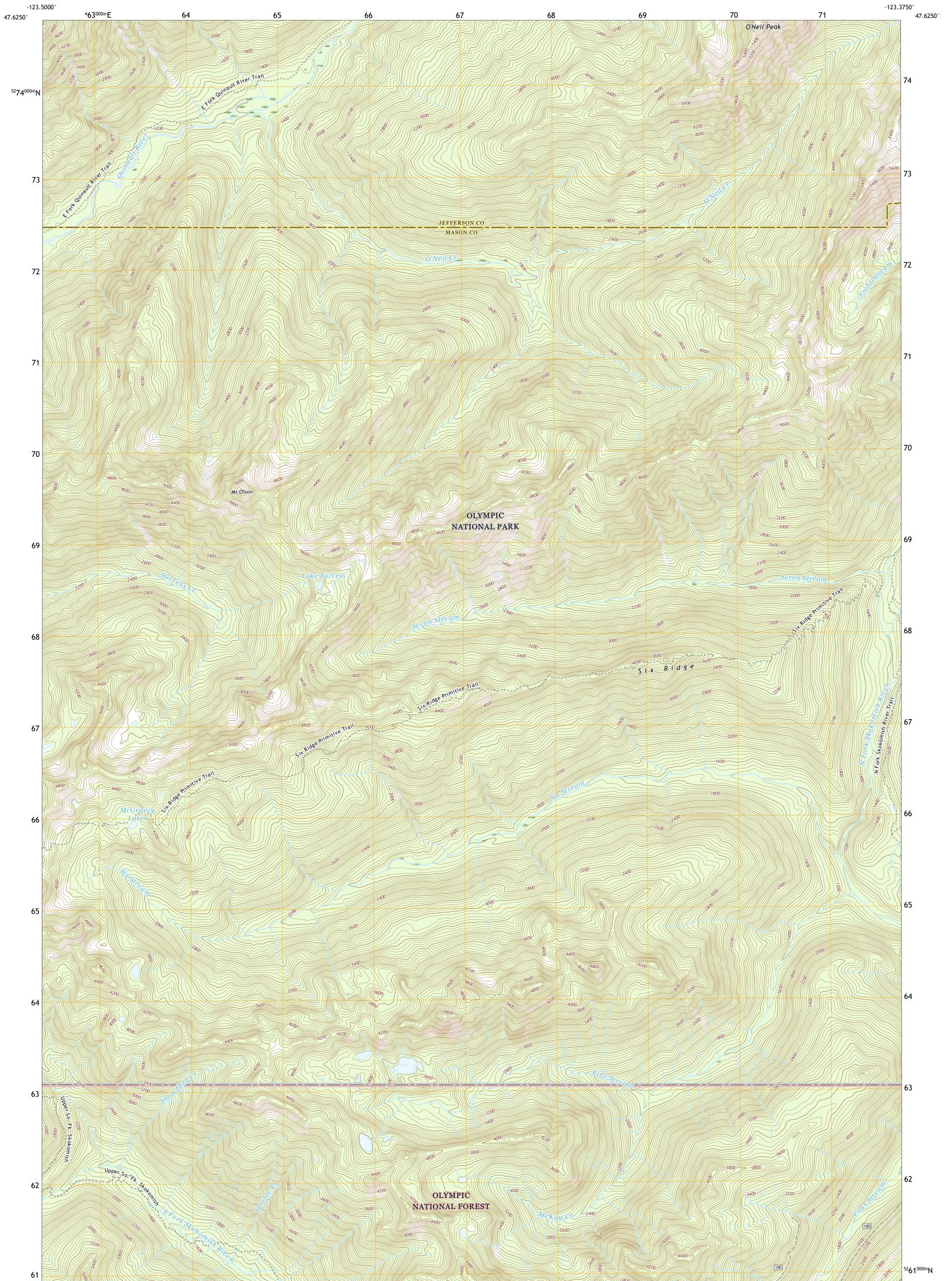






PORTST STRUCE

MOUNT OLSON QUADRANGLE WASHINGTON 7.5-MINUTE SERIES





Produced by the United States Geological Survey North American Datum of 1983 (NAD83) World Geodetic System of 1984 (WGS84). Projection and 1 000-meter grid:Universal Transverse Mercator, Zone 10T This map is not a legal document. Boundaries may be generalized for this map scale. Private lands within government reservations may not be shown. Obtain permission before entering private lands.





NSN. 7 6 4 3 0 1 6 4 0 2 2 6 7 NGA REF NO. US GS X 2 4 K 3 0 7 3 8