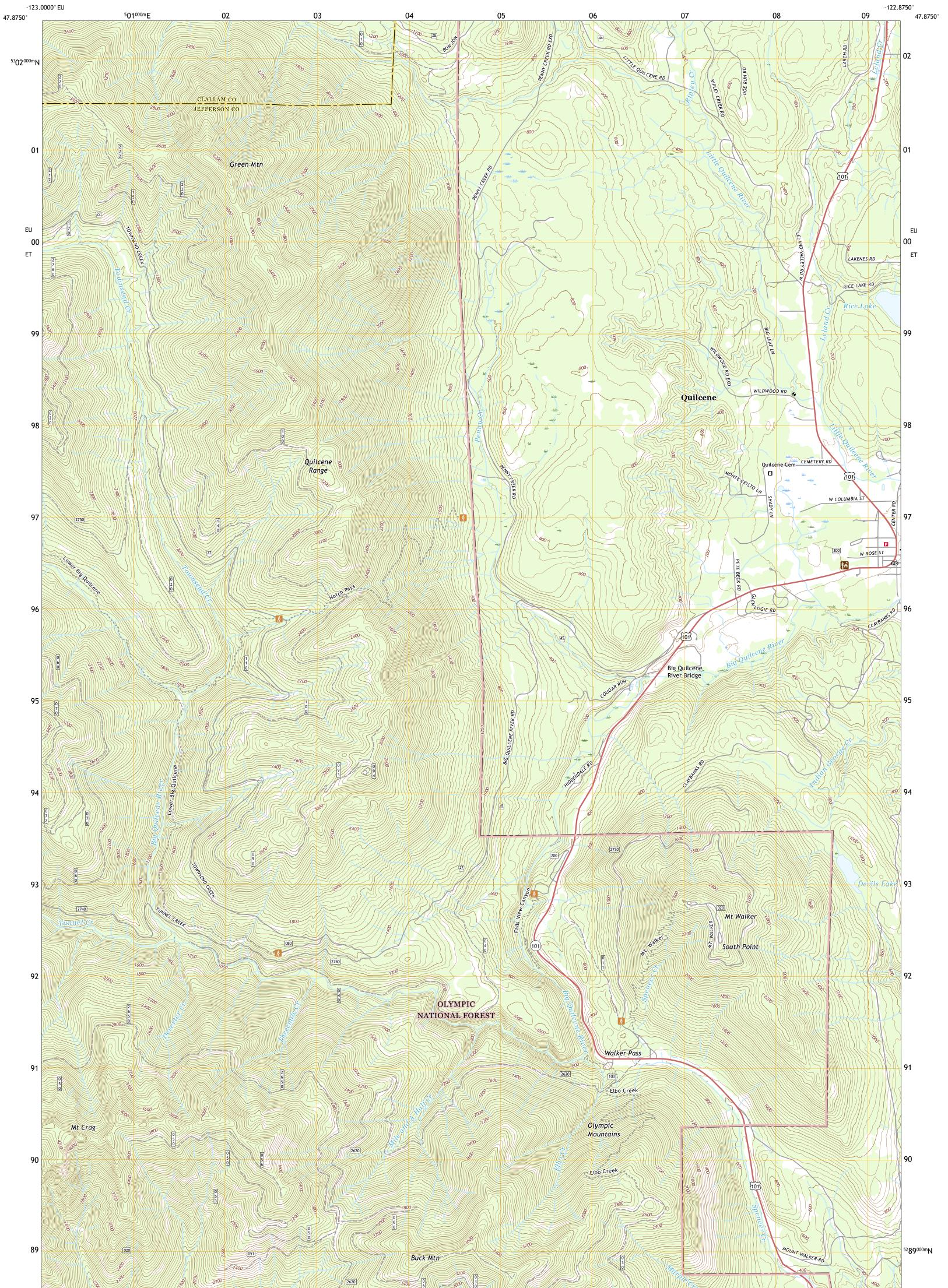


The National Map US Topo

UTS STREET


MOUNT WALKER QUADRANGLE WASHINGTON 7.5-MINUTE SERIES

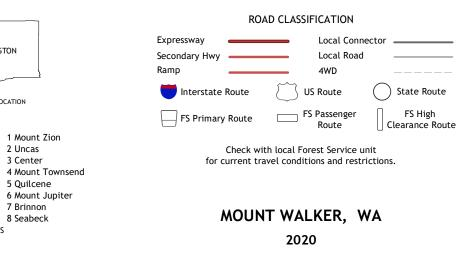




Produced by the United States Geological Survey North American Datum of 1983 (NAD83) World Geodetic System of 1984 (WGS84). Projection and 1 000-meter grid:Universal Transverse Mercator, Zone 10T This map is not a legal document. Boundaries may be generalized for this map scale. Private lands within government reservations may not be shown. Obtain permission before entering private lands.

Imagery......NAIP, July 2015 - November 2015 Roads......U.S. Census Bureau, 2016 Roads within US Forest Service Lands.......FSTopo Data with limited Forest Service updates, 2013 Names.......GNIS, 1979 - 2019 Hydrography.....GNIS, 1979 - 2019 Hydrography.....National Hydrography Dataset, 2004 Contours.....Nultiple sources; see metadata file 2017 - 2018 Public Land Survey System......BLM, 2019 Wetlands......FWS National Wetlands Inventory 1973 - 1980





1 Mount Zion

2 Uncas

3 Center

5 Quilcene

7 Brinnon

8 Seabeck

5

