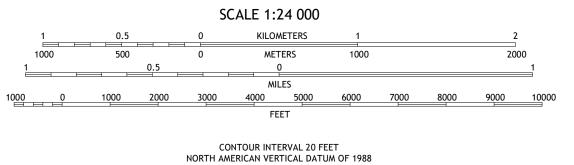
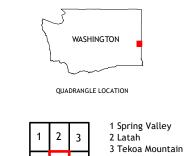


Grid Zone Designation



This map was produced to conform with the National Geospatial Program US Topo Product Standard, 2011. A metadata file associated with this product is draft version 0.6.18




ADJOINING QUADRANGLES

4 Rosalia 5 Tekoa 6 Steptoe 7 Garfield

8 Farmington





NSN. 7643016402336 NGA REF NO. USGSX24K32779