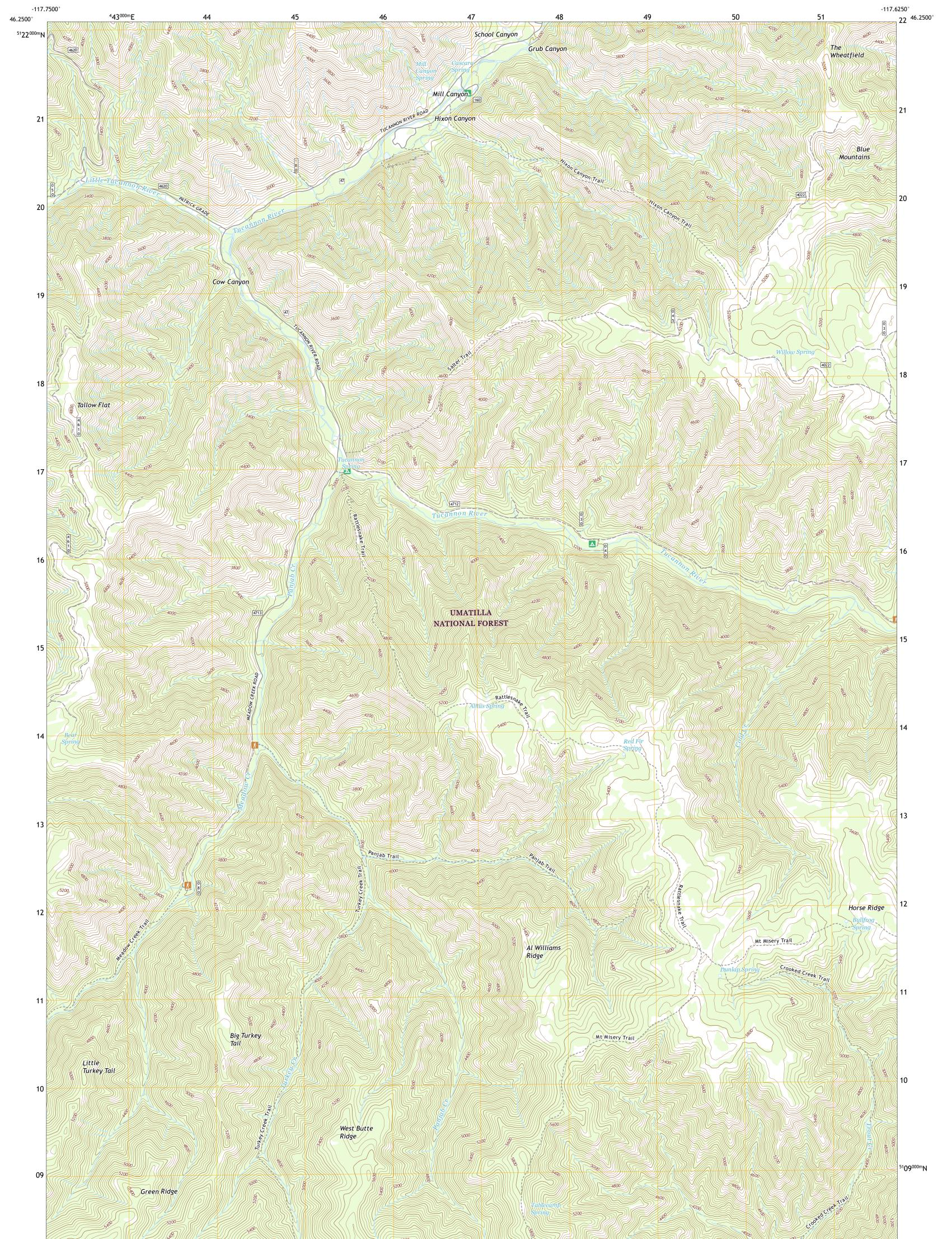



U.S. DEPARTMENT OF THE INTERIOR U.S. GEOLOGICAL SURVEY




PORTEST STATUS

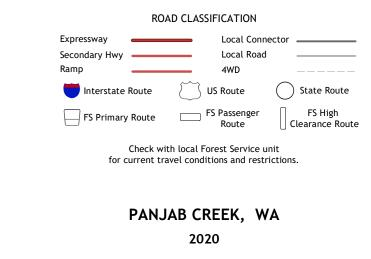
PANJAB CREEK QUADRANGLE WASHINGTON - COLUMBIA COUNTY 7.5-MINUTE SERIES





Produced by the United States Geological Survey North American Datum of 1983 (NAD83) World Geodetic System of 1984 (WGS84). Projection and 1 000-meter grid:Universal Transverse Mercator, Zone 11T This map is not a legal document. Boundaries may be generalized for this map scale. Private lands within government reservations may not be shown. Obtain permission before entering private lands.





1 Cahill Mountain

2 Hopkins Ridge

3 Rose Springs 4 Eckler Mountain

5 Stentz Spring

7 Oregon Butte

8 Diamond Peak

6 Godman Spring